

Commission on the Limits of the Continental Shelf

SUMMARY OF RECOMMENDATIONS OF THE COMMISSION ON THE LIMITS OF THE CONTINENTAL SHELF IN REGARD TO THE SUBMISSION MADE BY NORWAY IN RESPECT OF BOUVETØYA AND DRONNING MAUD LAND ON 4 MAY 2009¹

Recommendations prepared by the Subcommission established for the consideration of the Submission made by Norway

Approved by the Subcommission on 11 August 2016

Approved by the Commission, with amendments, on 8 February 2019

¹ The aim of this Summary is to provide information which is not of confidential or proprietary nature in order to facilitate the function of the Secretary-General in accordance with Rule 11.3 of Annex III to the Rules of Procedure. This Summary is based on excerpts of the Recommendations and may refer to material not necessarily included either in the full Recommendations or this Summary.

TABLE OF CONTENTS

DEFINED.	
GLOSSARY OF TERMSI	П
I. INTRODUCTION	1
II. CONTENTS OF THE SUBMISSION	4
A. Original Submission	4 4
III. EXAMINATION OF THE SUBMISSION BY THE SUBCOMMISSION	5
A. Examination of the format and completeness of the Submission B. Preliminary analysis of the Submission C. Main scientific and technical examination of the Submission	5
IV. RECOMMENDATIONS OF THE COMMISSION IN RESPECT OF BOUVETØYA	6
1. Geographical and geological description of the region. 2. The determination of the foot of the continental slope (article 76, paragraph 4(b)) 2.1 Considerations	88455555600
ANNEX I: TABLES OF COORDINATES, FOOT OF CONTINENTAL SLOPE POINTS AND OTHE INFORMATION RELATED TO THE ESTABLISHMENT OF THE OUTER EDGE OF TH CONTINENTAL MARGIN BEYOND 200 M (TABLE 1) AND THE DELINEATION OF THE OUTE LIMITS OF THE CONTINENTAL SHELF BEYOND 200 M (TABLE 2) AS RECOMMENDED BY TH COMMISSION, BASED ON THE SUBMISSION BY NORWAY IN RESPECT OF BOUVETØYA AN DRONNING MAUD LAND MADE ON 4 MAY 2009	IE IE IC

GLOSSARY OF TERMS

200 M line	Line at a distance of 200 nautical miles from the baselines from which the breadth of the territorial sea is measured
2,500 m isobath	A line connecting the depth of 2,500 metres
Article 76	Article 76 of the Convention
Baselines	Baselines from which the breadth of the territorial sea is measured
BOS	Base of the continental slope
Commission	Commission on the Limits of the Continental Shelf
Convention	United Nations Convention on the Law of the Sea of 10 December 1982
Depth constraint	Constraint line determined at a distance of 100 M from the 2,500 m isobath
Distance constraint	Constraint line determined at a distance of 350 M from the baselines from which the breadth of the territorial sea is measured
Distance formula line	Line delineated by reference to fixed points determined at a distance of not more than 60 nautical miles from the foot of the continental slope
Distance formula point	Fixed point determined at a distance of not more than 60 nautical miles from the foot of the continental slope
DOALOS	Division for Ocean Affairs and the Law of the Sea, Office of Legal Affairs, United Nations
FOS	Foot of the continental slope
Guidelines	Scientific and Technical Guidelines of the Commission (CLCS/11 and CLCS/11/Add.1)
M	Nautical mile
Rules of Procedure	Rules of Procedure of the Commission (CLCS/40/Rev.1)
Secretary-General	Secretary-General of the United Nations
Sediment thickness formula line	Line delineated by reference to the outermost fixed points at each of which the thickness of sedimentary rocks is at least 1 per cent of the shortest distance from such point to the foot of the continental slope
Sediment thickness formula point	Fixed point at which the thickness of sedimentary rocks is at least 1 per cent of the shortest distance from that point to the foot of the continental slope

(page left intentionally blank)

I. INTRODUCTION

- On 4 May 2009, Norway submitted to the Commission, through the Secretary-General¹ of the United Nations, information on the limits of the continental shelf beyond 200 M from the baselines from which the breadth of the territorial sea is measured in respect of Bouvetøya and Dronning Maud Land, in accordance with paragraph 8 of article 76 of the Convention (the "Submission").
- 2 The Convention entered into force for Norway on 24 July 1996.
- The Submission was "for two separate areas, in the South Atlantic Ocean adjacent to Bouvetøya and in the Southern Ocean adjacent to Dronning Maud Land." Consistent with particular circumstances concerning the area south of 60 degrees South Latitude and Antarctica, Norway requested the Commission, by note verbale dated 4 May 2009, "in accordance with its rules not to take any action for the time being with regard to information in this submission that relates to the continental shelf appurtenant to Antarctica, including Dronning Maud Land."
- On 5 May 2009, the Secretary-General issued Continental Shelf Notification CLCS.30.2009.LOS² to make public the Executive Summary of the Submission in accordance with rule 50 of the Rules of Procedure. Pursuant to rule 51 of the Rules of Procedure, the consideration of the Submission was included in the agenda of the twenty-fifth session of the Commission from 15 March to 23 April 2010.
- 5 Pursuant to section 2 of Annex III to the Rules of Procedure, a presentation of the Submission was made to the plenary of the twenty-fifth session of the Commission on 9 April 2010, by Olav Myklebust, Acting Director-General of the Legal Affairs Department of the Ministry of Foreign Affairs and head of delegation. The delegation of Norway also included Morten Wetland, Permanent Representative of Norway to the United Nations, and a number of advisers. In addition to elaborating on substantive points of the Submission, Mr. Myklebust indicated that Mr. Harald Brekke, member of the Commission,³ had assisted Norway by providing scientific and technical advice with respect to the Submission. Mr. Myklebust also noted that there were no notes verbales by States with respect to the part of the Submission relating to Bouvetøya and that there were no neighbouring States near Bouvetøya. He also noted that Norway had requested the Commission, by note verbale dated 4 May 2009, consistent with particular circumstances concerning the area south of 60 degrees south, not to take any action for the time being with regard to information in the Submission relating to the continental shelf appurtenant to Dronning Maud Land.
- The Commission took note of the note verbale from Norway dated 4 May 2009 on the issue of Dronning Maud Land. The Commission also took note of the communications addressed to the Secretary-General in connection with it, namely the notes verbales from the United States of America, dated 4 June 2009; the Russian Federation, dated 15 June 2009; India, dated 31 August 2009; the Netherlands, dated 30 September 2009; and Japan, dated 19 November 2009. In view of all these communications, the Commission

¹ On whose behalf the Submission was received by DOALOS.

² See Continental Shelf Notification CLCS.30.2009.LOS at http://www.un.org/depts/los/clcs_new/submissions_files/submission_nor_30_2009.htm.

³ Mr. Brekke was a member of the Commission from 1997 to 2002, from 2002 to 2007 and from 2007 to 2012.

- decided not to consider and qualify the part of the Submission relating to the continental shelf appurtenant to Dronning Maud Land.
- 7 The Commission addressed the modalities for the consideration of the Submission and decided that, as provided for in article 5 of Annex II to the Convention and in rule 42 of the Rules of Procedure, the Submission would be addressed through the establishment of a Subcommission at a future session.
- The Subcommission for the consideration of the Submission made by Norway in respect of Bouvetøya and Dronning Maud Land was established on 26 August 2013 during the plenary of the thirty-second session of the Commission. The following members of the Commission were elected as members of the Subcommission: Messrs. Arshad. Charles. Glumov. Haworth. Kalngui and Oduro. The Commission agreed that in view of the absence of two of its members, a seventh member of the Subcommission would be appointed at a subsequent stage. In addition, in conformity with the decision taken at its twenty-fifth session (see para. 6), the Commission instructed the Subcommission to examine the information submitted in respect of Bouvetøya and not to consider the part of the submission relating to the continental shelf appurtenant to Dronning Maud Land. The Subcommission elected Mr. Haworth as its Chairperson, and Mr. Arshad and Mr. Oduro as its Vice-Chairpersons. Following his election to the Commission on 12 June 2014 by States Parties at their twenty-fourth Meeting (SPLOS/277), the Commission appointed Mr. Ravindra as the seventh member of the Subcommission at its thirty-fifth session (CLCS/85). In order to optimize the distribution of work among its members, the Commission decided that Mr. Lyu would assist the members of the Subcommission in the finalization of the recommendations at its forty-first session (CLCS/95).
- 9 Following its establishment, the Subcommission met during the thirty-third session of the Commission from 11 to 22 November 2013 to commence its consideration of the Submission and to conduct a preliminary examination of the Submission pursuant to paragraph 5(1) of Annex III to the Rules of Procedure. It determined that, given the volume and nature of the data contained in the Submission, the Subcommission would require additional time to examine all the data. The Subcommission verified the format and completeness of the Submission and decided to address the question of the test of appurtenance in the context of the main scientific and technical examination of the Submission.
- The Subcommission continued its examination of the Submission during the following sessions: thirty-fourth, thirty-fifth, thirty-sixth, thirty-seventh, thirty-eighth, thirty-ninth, fortieth and forty-first. During the course of the consideration of the submission, upon the advice of the Subcommission, Norway transmitted to the Secretary-General a revised Executive Summary and on 28 May 2015, the Secretary-General issued Continental Shelf Notification CLCS.30.2009.LOS.Rev.1⁴ giving it due publicity. During these sessions the Subcommission held 22 meetings with the Delegation in which it posed 20 questions in writing, presented nine preliminary considerations involving documents and presentations and a consolidated set of views and general conclusions covering the whole Submission, in accordance with paragraph 10.3 of Annex III to the Rules of Procedure. During the course of the examination of the Submission by the Subcommission, the Delegation

⁴ See Continental Shelf Notification CLCS.30.2009.LOS.Rev.1 at http://www.un.org/depts/los/clcs_new/submissions_files/submission_nor_30_2009.htm

- provided responses to the questions posed both in writing and as presentations, and provided additional material.
- 11 The Subcommission approved its Recommendations by majority in accordance with rule 37(1) of the Rules of Procedure on 11 August 2016 and submitted them to the Commission on 11 August 2016 for consideration and approval.
- 12 The Subcommission made a presentation to the Commission of the substance and rationale for its Recommendations on 15 August 2016. The Delegation subsequently made a presentation to the Commission on 16 August 2016 in accordance with paragraph 15.1 bis of Annex III to the Rules of Procedure.
- On 16 March 2017, following extensive deliberations on the draft 13 recommendations in the plenary, a member of the Commission expressed his view that all efforts to achieve consensus had been exhausted and moved to close the debate on the agenda item. Having given the floor, in accordance with rule 28, to one member who opposed the motion and one member who favoured it, the Chair put the motion to the vote. The Commission decided in favour of the motion. Subsequently, the Chair of the Commission put to the vote the approval of the recommendations as prepared by the Subcommission. The Commission took the vote on the approval of the draft recommendations, which did not obtain the required two-thirds majority of members present and voting. Some members of the Commission expressed their regret that the draft could not be adopted, given the considerable work of the Subcommission in the examination of the submission and extensive discussion with the delegation of Norway, as reflected in the draft recommendations. The Commission decided to defer further consideration of the item to the forty-fourth session.
- During the forty-fourth session, the Chair informed the Commission about a communication from Norway, dated 7 July 2017, in which the submitting State, in view of the election of new members of the Commission, had requested the opportunity to make a presentation pursuant to paragraph 15 (1 bis) of annex III to the Rules of Procedure. The Commission decided to accommodate that request, on the understanding that the Commission would apply, mutatis mutandis, the modus operandi established in that paragraph. Consequently, the presentation by Norway would merely be a repeat of the presentation that the submitting State had made on 16 August 2016, and it should not include new data or information. Following the presentations by the Subcommission and by the delegation of Norway, the Commission would resume deliberations on the recommendations in private.
- 15 Consequently, on 7 August 2018, Mr. Glumov reintroduced to the Commission the draft recommendations with regard to the submission made by Norway by repeating the presentation delivered by the Subcommission at the forty-first session. On the same day, the delegation of Norway made a presentation, in repetition of the one delivered at the forty-first session. The presentation was made by Kristian Jervell, Deputy Director-General for Legal Affairs of the Royal Norwegian Ministry of Foreign Affairs and head of the delegation and Harald Brekke, scientific and technical advisor.
- During the forty-seventh session, Subcommission recommendations were amended to clarify aspects concerning information provided by Norway and considerations of the Subcommission. These clarifications allowed the Commission to proceed, at the forty-ninth session, with further deliberations on the updated draft recommendations in the context of the latest presentations by the Delegation, the Subcommission and additional Member considerations. Some members of the Commission expressed their

disagreement in respect to several substantive aspects of the Recommendations. On 8 February 2019, following extensive deliberations on the draft recommendations in the plenary, the Commission approved, by majority in accordance with rule 37(1) of the Rules of Procedure of the Commission (CLCS/40/Rev.1), the Recommendations of the Commission on the Limits of the Continental Shelf in regard to the submission made by Norway in respect of Bouvetøya and Dronning Maud Land on 4 May 2009, with amendments.

- 17 The Commission issued these Recommendations, taking into consideration article 6 of Annex II to the Convention and the internal procedures and the methodology outlined in the following documents of the Commission: the Rules of Procedure, and the Guidelines.
- The Recommendations of the Commission are based on the scientific and technical data and other material provided by Norway in relation to the implementation of article 76. The Recommendations of the Commission only deal with issues related to article 76 and Annex II to the Convention and shall not prejudice matters relating to delimitation of boundaries between States with opposite or adjacent coasts, or prejudice the position of States which are party to a land or maritime dispute, or application of other parts of the Convention or any other treaties.
- 19 The Commission makes these Recommendations to Norway in fulfilment of its mandate as contained in paragraph 8 of article 76 and articles 3 and 5 of Annex II to the Convention.
- The Commission makes Recommendations to coastal States on matters related to the establishment of the outer limits of their continental shelf in accordance with paragraph 8 of article 76, of the Convention. Pursuant to this paragraph, the limits of the shelf established by a coastal State on the basis of these Recommendations shall be final and binding.
- 21 Throughout the examination of the Submission, the Subcommission requested and received support from the Division for Ocean Affairs and the Law of the Sea, Office of Legal Affairs of the United Nations.

II. CONTENTS OF THE SUBMISSION

A. Original Submission

- The original Submission received on 4 May 2009 contained three parts: an Executive Summary; a Main Body which is the analytical and descriptive part; and Scientific and Technical Data.
- The Submission relates to "two separate areas, in the South Atlantic Ocean adjacent to Bouvetøya and in the Southern Ocean adjacent to Dronning Maud Land". However, the Subcommission was instructed by the Commission (see para. 8) to consider the information submitted in respect of Bouvetøya and not to consider that part of the Submission relating to the continental shelf appurtenant to Dronning Maud Land.

B. Communications and additional material

In the course of the examination of the Submission by the Subcommission, the Delegation submitted additional material, including, responses to questions, requests for clarification and written preliminary considerations by the Subcommission.

III. EXAMINATION OF THE SUBMISSION BY THE SUBCOMMISSION

A. Examination of the format and completeness of the Submission

25 Pursuant to paragraph 3 of Annex III to the Rules of Procedure, the Subcommission examined and verified the format and completeness of the Submission.

B. Preliminary analysis of the Submission

- 26 Pursuant to paragraph 5 of Annex III to the Rules of Procedure, the Subcommission undertook a preliminary analysis of the Submission, in accordance with article 76 of the Convention and the Guidelines and determined that:
 - (a) the question of the test of appurtenance should be addressed as a matter of substance, in the context of the main scientific and technical examination of the Submission;
 - (b) the proposed outer limits of Norway's continental shelf for Bouvetøya beyond 200 M consist of 60 M formula points and the applied constraints;
 - (c) the construction of the outer limits of the continental shelf contains straight line segments not exceeding 60 M in length;
 - (d) the advice of any other member of the Commission and/or a specialist in accordance with rule 57 of the Rules of Procedure, or the cooperation of relevant international organizations, in accordance with rule 56, would not be sought; and
 - (e) additional time would be required to review all data and to prepare the Recommendations during future sessions of the Commission.

C. Main scientific and technical examination of the Submission

- Pursuant to paragraph 9 of Annex III to the Rules of Procedure, the Subcommission conducted an examination of the Submission based on the Guidelines and evaluated the following, as applicable:
 - (a) the data and methodology employed by the coastal State to determine the location of the foot of the continental slope;
 - (b) the methodology used to determine the formula line at a distance of 60 M from the foot of the continental slope;
 - (c) the data and methodology used to determine the formula line delineated by reference to the outermost fixed points at each of which the thickness of sedimentary rocks is at least 1 per cent of the shortest distance from such point to the foot of the continental slope, or not less than 1 kilometre in the cases in which the Statement of Understanding applies;
 - (d) the data and methodology employed in the determination of the 2,500-metre isobath;
 - (e) the methodology used to determine the constraint line at a distance of 100 M from the 2,500-metre isobath;
 - (f) the data and methodology used to determine the constraint line at a distance of 350 M from the baselines from which the breadth of the territorial sea is measured;
 - (g) the construction of the formulae line as the outer envelope of the two formulae:

- (h) the construction of the constraint line as the outer envelope of the two constraints:
- (i) the construction of the inner envelope of the formulae and constraint lines;
- (j) the delineation of the outer limit of the continental shelf by means of straight lines not longer than 60 M with a view to ensuring that only the portion of the seabed that satisfies all the provisions of article 76 of the Convention and the Statement of Understanding is enclosed;
- (k) the estimates of the uncertainties in the methods applied, with a view to identifying the main source(s) of such uncertainties and their effect on the Submission; and
- (I) whether the data submitted are sufficient in terms of quantity and quality to justify the proposed limits.
- 28 In the conduct of its examination of the Submission, the Subcommission:
 - (a) examined the data and information supporting every FOS point selected for the establishment of the outer edge of the continental margin;
 - (b) sought clarifications and additional data from the Delegation, where necessary, by dialogue between the Delegation and the Subcommission;
 - (c) presented preliminary views and conclusions to the Delegation; and
 - (d) made a comprehensive presentation of the views and general conclusions to the Delegation, at an advanced stage of the examination of the Submission as provided for in paragraph 10.3 of Annex III to the Rules of Procedure.

IV. RECOMMENDATIONS OF THE COMMISSION IN RESPECT OF BOUVETØYA

29 The Submission by Norway of 5 May 2009 is in respect of Bouvetøya and Dronning Maud Land. However, the current recommendations of the Commission relate only to the continental shelf appurtenant to Bouvetøya, an island in the South Atlantic.

1. Geographical and geological description of the region

Norway submits that Bouvetøya is located in the middle of the southern part of the South Atlantic Ocean. The island, at approximately 54.4° South Latitude and 3.4° East Longitude is situated approximately 280 km east of the Bouvet Triple Junction where the South American, the African and the Antarctic lithospheric plates meet. The plate boundaries are constituted by three separate spreading ridge systems, the Mid-Atlantic Ridge, the South American-Antarctic Ridge, and the Southwest Indian Ridge (Figure 1).

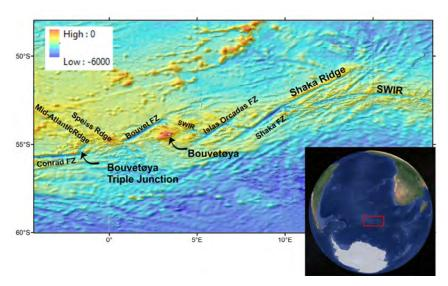


Figure 1: Physiographic elements in the vicinity of Bouvetøya as referred to in these Recommendations [SWIR: Southwest Indian Ridge, FZ: Fracture Zone] (Figure drafted by Commission)

- The following description of the plate tectonic history is adapted from the presentation to the Commission by the Delegation on 9 April 2010 referring to Konig and Jokat (2006) and Marks and Tikku (2001) and more recently by their reference to Wen (2006):
 - At the beginning of the continental breakup in the Middle Jurassic (167.2 Ma), the African continent was located with the Antarctic continent to the east and the South American continent to the south and west. The location of the Bouvet Hotspot at that time is shown by a red spot in Figure 2;

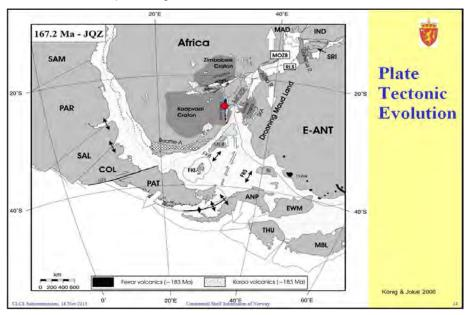


Figure 2: Location of the Bouvet Hotspot in the Middle Jurassic (indicated by red spot) (NOR1-PRE-01-18-11-2013 from König and Jokat, 2006)

 In the earliest Cretaceous, extension and opening started between the Antarctic and South American continents while the Bouvet Hotspot remained in the same position relative to the South African margin. The

- African continent retained a fixed position relative to the mantle, while the other continents were moving:
- By the mid-early Cretaceous, extension and break-up started between the African and South American continents. This process initiated the formation of the present South Atlantic Ocean, but the Bouvet Hotspot remained close to the African continent;
- By 118.0 Ma, the African continent started to move relative to the Bouvet Hotspot;
- Separation between the Malvinas-Falklands Plateau (MFP) and South Africa was complete by the late Cretaceous (96 Ma). The Bouvet Hotspot was positioned at the north-eastern end of the incipient Agulhas-Malvinas/Falklands Fracture Zone and all the three continents were then moving relative to the Bouvet Hotspot;
- Between 96 Ma and the present, the lithospheric plates moved over the Bouvet Hotspot which left a trail of its effects within the African plate (Figure 3); and

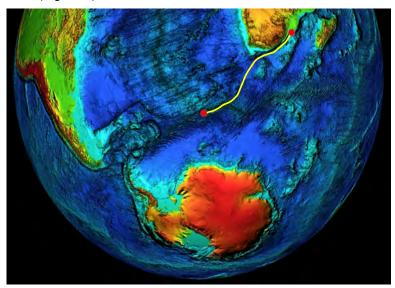


Figure 3: Postulated trail of the Bouvet Hotspot. (Slide 23 of NOR1-PRE-01-18-11-2013)

 The Bouvet Triple Junction, where all three lithospheric plates meet, lies just to the west of Bouvetøya, which overlies the hot spot area (Main Body, p.19) and "is interpreted to be the present position of the mantle plume" (Ligi et al., 1999).

2. The determination of the foot of the continental slope (article 76, paragraph 4(b))

32 The FOS should be established in accordance with paragraph 4(b) of article 76 of the Convention.

2.1 Considerations

In their Submission, Norway proposed that Bouvetøya is the surface expression of magmatism related to the Bouvet Hot Spot which is believed to have existed since the breakup of the Gondwana continent (after Konig and Jokat, 2006). The hot spot is considered to have had a stable location relative to the Earth's mantle, while the lithospheric plates were moving relative to it.

Norway contends that the lack of seismic activity for this section of the SWIR during recent times (Figure 4) indicates the degree to which it has been affected by the hot spot compared with other sections of the SWIR.

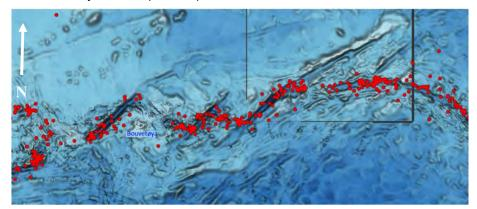


Figure 4: The locations of all earthquakes in the area as registered through time by the United States Geological Survey [All events subsequent to 1925 and greater than 3.6 magnitude]. (Figure 8 of NOR1-DOC-18-28-08-2015, north arrow added by Subcommission)

- Norway noted that "Bouvetøya sits on an elevated area, caused by hot spot volcanism eastwards along the SWIR arm of the Bouvet triple junction. [...] The elevated area is elongated with Bouvetøya located at its western end and with Shaka Ridge at its eastern, thus forming a ridge-like seafloor high. This seafloor high has a general depth of less than 3000 m, thereby rising more than 1000 m from the surrounding abyssal depths of 4000 m and more." (Main Body, page 21).
- In support of the morphological connection between the Bouvetøya Pedestal and the Shaka Ridge, Norway contracted additional surveys in 2016 which included a multibeam survey of the saddle between the two (Figure 5). These survey results further confirmed the morphological continuity, according to Norway.

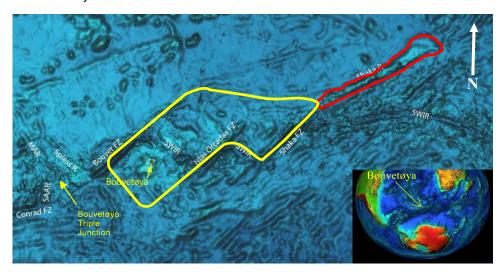



Figure 5: Physiographic elements in the vicinity of Bouvetøya as presented by Norway. The yellow polygon outlines the region of Bouvetøya Pedestal and the red polygon outlines the region of the Shaka Ridge. Inset: Location of Bouvetøya in the South Atlantic Ocean. (Figures from NOR1-PRE-01-18-11-2013, amended by Subcommission)

Norway provided a report "3D gravity and bathymetry data analysis in the Bouvet Island area" (in NOR1-DISC-06-19-02-2014) which postulates that


"...complex interplay between the hotspot and the spreading ridge determined the shape and extent of the depth anomaly". Norway asserts that this departure from expected seafloor depths is referred to as the Bouvet Depth Anomaly (BDA) (Figure 6).

Bathymetry of the BDA area

Residual Mantle Bouguer Gravity Anomalies (Assumed crustal thickness is 6km)



BDA i.e. Residual Seafloor Topography



Crustal Thickness (Density contrast is 350 kg m⁻³)

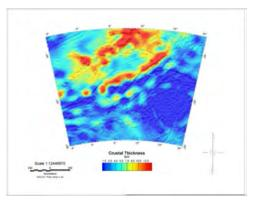


Figure 6: Figures from Minakov and Faleide: "3D gravity and bathymetry data analysis in the Bouvet Island area" (in NOR1-DISC-06-19-02-2014)

- Norway contends that this area of significant positive residual bathymetry is characterized by a thicker crust of different composition compared to the surrounding MORB-type oceanic crust of the abyssal plain. In other words, the residual bathymetry and crustal thickness are positively correlated. Furthermore, Georgen et al. (2001) showed that the BDA, with its thicker than normal oceanic crust, is associated with a distinct negative Residual Mantle Bouguer Anomaly (RMBA).
- Based on geophysical modelling Norway stated that "...this seafloor high is due to a depth anomaly caused by hot spot magmatism. It forms a morphologically continuous feature of substantially elevated seafloor characterized by a residual bathymetry on the order of 2000 3000 meters along its central axis." (NOR1 DOC-18-28-08-2015) (Figure 7). This anomaly was used as a guide by Norway to the location of the base of the slope of the seafloor high.




Figure 7: Three-dimensional map of the seafloor area adjacent to Bouvetøya (Figure A.3 from the Main Body of the Submission, north arrow and additional labels added by Subcommission)

40 Based on the available bathymetric profiles, Norway established a full envelope of foot of the slope points around the elevated area which includes the landmass of Bouvetøya (Figure 8).




Figure 8: Complete FOS envelope as proposed by Norway with the critical FOS points identified by white dots (NOR1-DISC-16-12-11-2014, north arrow added by Subcommission)

Norway established the FOS points by determining points of maximum change in gradient at the base of the slope of the seafloor high. The resulting FOS points envelop the entire above-mentioned discrete, elongate seafloor high, which thereby represents the submerged prolongation of the landmass of Bouvetøya. With respect to the continental margin in the immediate vicinity of Bouvetøya, the FOS points as originally submitted (Figure 9) lie within the Bouvet Fracture Zone immediately to the north of the Bouvetøya Pedestal, and

- within the Islas Orcadas Fracture Zone immediately to the south. Those FOS points to the southwest of Bouvetøya do not contribute to the outer edge of the continental margin.
- With respect to the continental margin in the vicinity of the Shaka Ridge, the FOS points as originally submitted by Norway lie in the Shaka Fracture Zone to the south of the margin and at the base of the northern flanks of the Shaka Ridge in its northern margin (Figure 9).




Figure 9: Initial envelope of FOS points encompassing Bouvetøya and the Shaka Ridge (Figure C.I.1.2.3 of Main Body, north arrow added by Subcommission)

- In its consideration of the base of the continental slope presented in the Submission, the Subcommission examined each of the following elements: The morphology and its continuity between each of the constituent parts of the composite seafloor high as proposed by Norway; the nature of the proposed hot spot and migration of lithospheric plates over it; the nature of the depth anomaly; and the geology and geochemistry of the constituent parts.
- The Subcommission identified the deepest point on the saddle (SWIR median valley) between Bouvetøya and the rest of the Pedestal to the northeast to be at a depth of approximately 2,000 m. Since this deepest point on the saddle is more than 1,000 m above the adjacent Base of Slope zone, the majority of the Subcommission agreed with Norway that there is morphological continuity between Bouvetøya and the rest of the Pedestal. (One member expressed the dissenting view that the continental margin could not include a segment of the SWIR which is an oceanic ridge, referring to paragraph 3 of article 76).
- Subsequent re-evaluation by Norway of the FOS points submitted, led them to suggest that the envelope might be expanded to include a lobe of residual seafloor topography (Figures 7 and 8) to the southeast. The Subcommission was not convinced of this extension. Furthermore, on closer examination of these FOS points, the Subcommission requested revision of FOS 10 as initially submitted, which was then substituted by points FOS ANTV3D and A2107L06A (as annotated in Figure 10). This then resulted in the Delegation proposing the envelope portrayed in Figure 8.

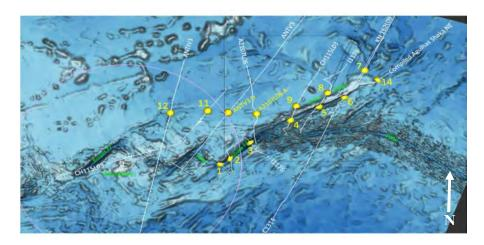


Figure 10: Critical FOS points from which the outer edge of the continental margin of Bouvetøya has been determined together with the bathymetric lines from which the FOS points were derived (Figure 1 from NOR1-DOC-19-17-11-2015, north arrow added by Subcommission)

- Norway revised the outer limits of its continental shelf on 19 May 2015 proposing that the Shaka Ridge was in geological continuity with Bouvetøya. Subsequently, an additional FOS point, FOS 14, was introduced by the Delegation at the eastern extremity of the Shaka Ridge (see Figure 10). At the request of the Subcommission, Norway then provided the Subcommission with a full Geocap analysis of each of the proposed FOS points.
- 47 The Subcommission then closely examined the morphological continuity between the Bouvetøya Pedestal and the Shaka Ridge (Figure 5). In this context, Norway provided additional bathymetric data between the two features. Sufficient additional single beam bathymetric data were collected to enable the Delegation to satisfy the Subcommission that there is morphological continuity from Bouvetøya up to the Shaka Ridge, with the deepest pass point at a depth of 3,000 m between the two being at an elevation of approximately 700 m above the BOS (Figure 11).

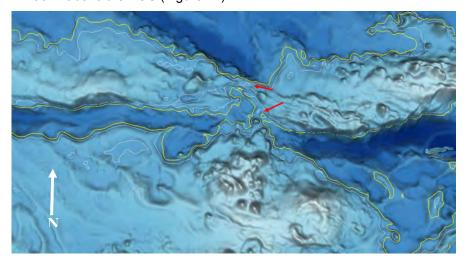


Figure 11: Contour map of the pass point within the Saddle Valley between Bouvetøya and the Shaka Ridge (Yellow line is 3,100 m contour; white line is 3,000 m contour) (Slide 15 of Norway presentation 11-07-2016 Presentation-part2, north arrow added by Subcommission)

48 Based on all of the data and material submitted by Norway, the majority of the Subcommission agreed with the approach adopted by Norway to define the

base of the continental slope associated with Bouvetøya. In particular, based on the morphological and bathymetric evidence, supplemented by other geological and geophysical data provided by Norway, the majority of the Subcommission agreed with the way the locations of FOS points FOS 1 to 9, 11, 12, 14, ANTV3D and A2107L06A were established (Figure 10).

The majority of the Subcommission agreed that eleven out of the twelve FOS points as originally submitted generate formula points beyond the 200 M line of Norway for Bouvetøya hence the Subcommission agreed that the test of appurtenance was satisfied (paragraphs 26(a) and 44). Six of these twelve FOS points (1, 2, 3, 10, 11 and 12) are associated with the Bouvetøya Pedestal, upon which Bouvetøya sits, and six are associated with the Shaka Ridge (4, 5, 6, 7, 8 and 9) (Figure 12).

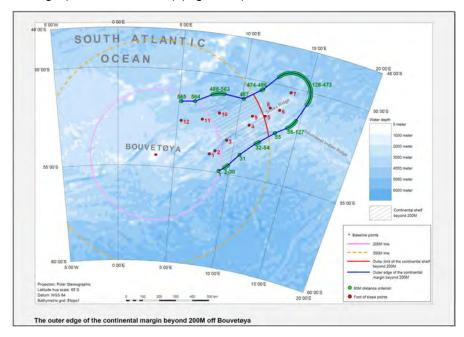


Figure 12: The 12 FOS points as originally submitted, eleven of which allowed the Submission to pass the test of appurtenance (Main Body, Figure C.I.3.1)

2.2 Recommendations

- Based on its consideration of the technical and scientific documentation contained in the Submission of Norway for the Bouvetøya region and the additional information provided by Norway in subsequent documents and its own analysis, the Commission concludes by majority that the test of appurtenance according to the criteria prescribed in Section 2.2 of the Scientific and Technical Guidelines is passed.
- The majority of members agreed with the determination by Norway of the FOS points listed in Table 1 of Annex I and that these fulfil the requirements of article 76 and Chapter 5 of the Guidelines. Consequently, the Commission recommends that these FOS points should form the basis for the establishment of the outer edge of the continental margin of Norway in respect of the Bouvetøya region.

3. The establishment of the outer edge of the continental margin (article 76, paragraph 4(a))

The outer edge of the continental margin of Norway in the Bouvetøya region should, for the purposes of the Convention, be established in accordance with paragraph 4(a) of article 76 of the Convention.

3.1 The application of the 60 M distance formula (article 76, paragraph 4(a)(ii))

- The outer edge of the continental margin is based entirely on fixed points constructed at a distance of not more than 60 M from FOS points on the continental margin of Norway in respect of Bouvetøya, in accordance with the provision contained in paragraph 4(a)(ii) of article 76 of the Convention.
- 54 The FOS points are: FOS 1 to 9, 11, 12, 14, ANTV3D and A2107L06A (Figure 10; Table 1, Annex I).
- The Commission agrees with the procedure and its accuracy by which these points have been established by Norway in respect of Bouvetøya.

3.2 The application of the 1% sediment thickness formula (article 76, paragraph 4(a)(i))

56 In the Bouvetøya region, Norway submitted no fixed points based on the sediment thickness provision of paragraph 4(a)(i) of article 76 of the Convention.

3.3 Configuration of the Outer Edge of the Continental Margin

57 The outer edge of the continental margin extends, from the 200 M line of Norway, in a general northeasterly direction from Bouvetøya to encompass the Shaka Ridge.

3.4 Recommendations

Norway established the outer edge of the continental margin beyond 200 M in the Bouvetøya region based on fixed points not more than 60 M from the foot of the continental slope (Figure 13) and straight line segments not exceeding 60 M connecting these points (as shown in Figure 14), as described in section 3.1 and in accordance with paragraph 7 of article 76 of the Convention. The Commission recommends that the location of the outer edge of the continental margin be used as the basis for delineating the outer limits of the continental shelf in this region, taking into account the constraints in article 76, paragraph 5.

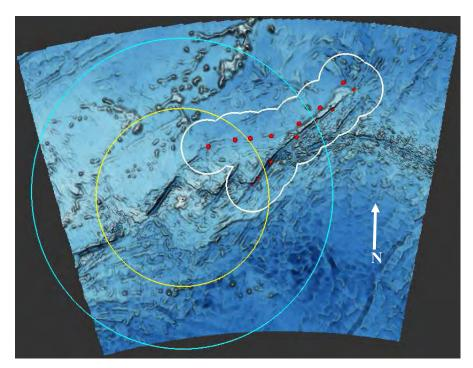


Figure 13*: FOS points (in red) and the 60 M formula arcs derived from them (in white). 200 M line shown in yellow; Distance constraint line shown in light blue.

4. The application of the constraint criteria (article 76, paragraphs 5 & 6))

- The fixed points comprising the line of the outer limits of the continental shelf shall be based on the established outer edge of the continental margin as described in section 3.1, taking into consideration the constraints contained in paragraphs 5 and 6 of article 76 of the Convention.
- The fixed points comprising the line of the outer limits of the continental shelf on the seabed, drawn in accordance with paragraphs 4(a)(i) and (ii) of article 76 of the Convention, either shall not exceed 350 M from the baselines from which the breadth of the territorial sea is measured, or shall not exceed 100 M from the 2,500 m isobath.
- For the outer limits of the continental shelf in the Bouvetøya region, Norway has invoked a combination of the distance and the depth constraints. In the vicinity of Bouvetøya, consideration of the outer limits of the continental shelf only involves an examination of the construction of the distance constraint line. However, in the vicinity of the Shaka Ridge, consideration of the outer limits also involves consideration of the application of the depth constraint (Figure 14). In the view of the Commission, the application of the depth constraint involves the examination of whether the relevant seafloor high, the Shaka Ridge, may be considered a natural component of the continental margin.

^{*} The illustrative maps marked by an asterisk are prepared by the Division for Ocean Affairs and the Law of the Sea, Office of Legal Affairs, United Nations, upon the request of the Subcommission established to consider the Submission made by Norway in respect of Bouvetøya and Dronning Maud Land on the basis of the submitted information. The designation employed and the presentation of material on these maps does not imply the expression of any opinion whatsoever on the part of the Secretariat of the United Nations concerning the legal status of any country, territory, city or area or of its authorities, or concerning the delimitation of its frontiers or boundaries.

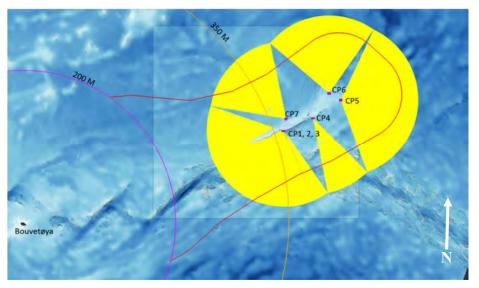


Figure 14. Map showing seven 2500 m depth points identified for the construction of the depth constraint. The connection polygons connecting the depth points and the constraint line are shown in yellow. The outer edge of the continental margin line is shown in red. (Figure 1 of NOR1-DOC-21-02-12-2015.pdf, north arrow added by Subcommission)

- Norway claims that Bouvetøya and its submerged Pedestal comprises volcanic rocks (<1.4 Ma) associated with the hot spot area (Main Body, page 19). It contends that hot spot activity resulted in formation of anomalous crust beneath Bouvetøya, uplifting the Pedestal and affecting parts of the seafloor in the area. Norway proposed that the zone of anomalous crust extends from Bouvetøya in the west through the Pedestal to the eastern end of the Shaka Ridge (O'Connor et al., 2012). The oblique trend of the Shaka Ridge to the pervasive NE trend of the spreading-related fracture zones, its thickened crust, and geochemical and petrographic dissimilarity to MORB are used by Norway to illustrate the consequences of Ridge-Hot spot interaction (Bouvet_Geopresentation JIF (2013 11 20)).
- According to Norway, the results of the geochemical analysis of samples collected from the Pedestal (both onshore and offshore) including those from the affected section of the SWIR are both indistinguishable from each other and markedly different from that of oceanic basalts of the SWIR (Simonov, 1996, 2000) (Figures 15 and 16).

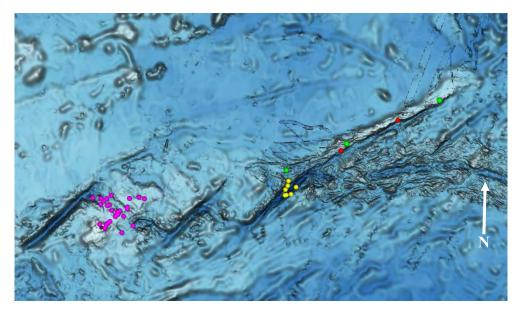


Figure 15*: Location of rock samples in the vicinity of Bouvetøya (Pink Dots, after Simonov, 1996, 2000; Yellow Dots after Dick, 1989; Red Dots after Lin et al. 2001 and Dick et al. 2003); and locations of 2016 dredge samples as Green Dots)

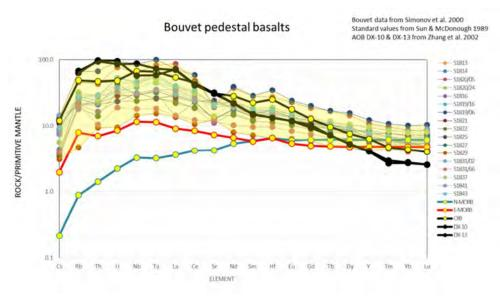


Figure 16: Comparison of Geochemistry of Trace elements of rock samples from the Bouvetøya Pedestal (in yellow shaded area) and MORB (blue line) (NOR1-DISC-22-28-07-2015 Presentation – Part 2, slide 25)

Using published results from rock samples and data from additional dredge samples taken in 2016, Norway maintains that there is additionally a geochemical affinity between Shaka Ridge and the Pedestal that further supports the connection between the two regions. Norway showed geochemical analyses of Bouvetøya rock samples that are enriched in incompatible trace elements and display an alkaline character. Norway argues that these results are comparable to alkali-olivine basalts of ocean island type that are generated by deep seated mantle plumes indicating that Bouvetøya and its Pedestal are not part of normal oceanic crust of the deep ocean floor. The basalts from the Shaka Ridge are clinopyroxene phyric, which according

- to Norway are characteristic of hotspot related basalts and anomalous for typical mid-ocean ridge basalts of the SWIR.
- The Subcommission notes that the Pedestal, comprising Bouvetøya and the area immediately to the north-east that includes a section of the South West Indian Ridge (SWIR), has been affected by the influence of the hot spot. The Subcommission agrees that results of the geochemical analysis of samples collected from the Pedestal (both onshore and offshore), including those from the affected section of the SWIR, are both indistinguishable from each other and markedly different from that of oceanic basalts of the SWIR (see paragraph 49 et seq.).
- The Subcomission was still not convinced on the nature of the Shaka Ridge as a submarine elevation. In order to further support their views in this regard, Norway undertook dredge sampling on the Shaka Ridge in 2016.
- Of 88 samples collected, 35 were identified as having little alteration. Only the 67 non-metamorphosed, magmatic rocks (basalts and volcanic slag and pumice) were considered by Norway as being of local origin, the remaining samples being ice rafted rocks from elsewhere. Of the 14 basalt samples, 11 were calc-alkaline basalts, commonly identified as having been generated in a subduction zone (Williams and Eubank, 1995). Norway provided evidence of the affinity between the calc-alkaline samples and those from the South Sandwich Islands (Pearce et al, 1995). The remaining three samples were alkaline basalts commonly identified as having been generated above a mantle plume (Crosby et al, 2006). The geochemical nature of these samples falls within the trace element envelope of those from the Bouvetøya Pedestal (Figure 17). Three samples, one of which had a freshly broken surface implying it was broken loose by the dredge (F-B-2016-3.2.13), were recovered from the Shaka Ridge. Norway presented this (and the previous petrographic observations) as evidence of the geological continuity between the Shaka Ridge and the Bouvetøya Pedestal.

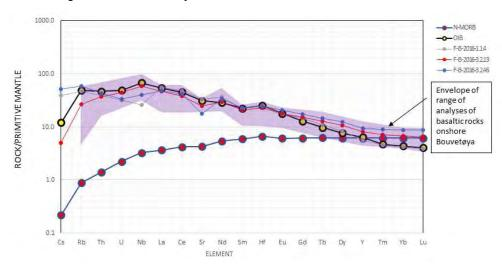


Figure 17: Comparison of Geochemistry of Trace Elements of rock samples from the Shaka Ridge (grey, red and blue small solid circles) and the envelope of geochemical analyses of rock samples from onshore Bouvetøya. (Slide 42 of the 11072016 Presentation by Delegation)

As a result of the geochemical nature of the samples from Shaka Ridge falling within the trace element envelope of those from the Bouvetøya Pedestal, the majority of the Subcommission agreed that the Shaka Ridge is a submarine elevation in the sense of paragraph 6 of article 76 of the Convention.

4.1 The construction of the distance constraint line

The distance constraint line submitted by Norway is constructed by arcs at 350 M distance from the baselines (Figure 13). The Commission agrees with the methodology and its accuracy applied by Norway in the construction of this constraint line.

4.2 The construction of the depth constraint line

- The Delegation of Norway informed the Subcommission in the meeting of 6 March 2015 that Norway intended to submit a Revised Executive Summary in support of the Shaka Ridge being a submarine elevation in the sense of paragraph 6 of article 76. Consequently, in NOR1-DOC-17-18-06-2015, Norway provided information supporting the construction of the depth constraint line. Seven depth points were found within the interval 2,500 ± 25 meters, in accordance with previous recommendations adopted by the Commission, and Norway used these points to construct the depth constraint.
- The majority of members of the Commission is in agreement with Norway that the Shaka Ridge is a submarine elevation in the sense of paragraph 6 of article 76. The Commission agrees with Norway that the depth constraint of 100 M seaward of the 2,500 m isobath is an applicable constraint on the Shaka Ridge, and agrees with the methodology and its accuracy applied by Norway in the construction of this constraint line (Figure 14).

4.3 The construction of the combined constraints line

In the Bouvetøya region, Norway proposed in its Revised Executive Summary a constraint line based on the combination of lines constructed by the application of both the distance and depth constraints contained in paragraph 5 of article 76 of the Convention (see sections 4.1 and 4.2 above). The Commission agrees with the methodology and its accuracy by which the combined constraint line is constructed for the entire continental margin of Norway in respect of Bouvetøya (Figure 18).

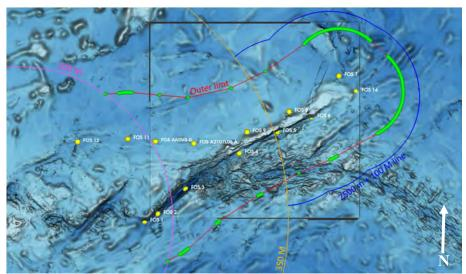


Figure 18: The distance constraint (orange) and the depth constraint (dark blue) in combination constitute the combined constraint line. The outer limit of the continental shelf (paragraph 7 of article 76) is delineated by FOS + 60 M arcs (green points) and straight lines not exceeding 60 M in length (red) (Submitted by Norway on 2016_02_19, north arrow added by Subcommission)

73 The outer limits of the continental shelf result from the application of the combined constraints line determined according to paragraph 73 above. In the Bouvetøya region as contained in the Submission of Norway dated 4 May 2009 and as revised on 19 May 2015, the outer limits of the continental shelf consist of fixed points connected by straight lines not exceeding 60 M in length. The fixed points are listed in Table 2, Annex I. The fixed points are established in accordance with article 76 of the Convention, or points located on Norway's 200 M line associated with Bouvetøya (Figure 19).




Figure 19: The outer limit of the continental shelf beyond 200 M off Bouvetøya (Figure 2 of the Revised Executive Summary, with revised depth constraint submitted by Norway 2016_02_19).

5. Recommendations for Norway in respect of Bouvetøya (article 76, paragraph 8)

- 74 The majority of members of the Commission agrees with the determination of the fixed points listed in Table 2, Annex I, establishing the outer edge of the continental margin of Norway in respect of Bouvetøya. The Commission recommends that the delineation of the outer limits of the continental shelf of Norway in respect of Bouvetøya be conducted in accordance with paragraph 7 of article 76 of the Convention by straight lines not exceeding 60 M in length, connecting fixed points, defined by coordinates of latitude and longitude. Further, the Commission agrees with the methodology and its accuracy applied in delineating the outer limits of the continental shelf of Norway in respect of Bouvetøya, including the determination of the fixed points listed in Table 2, Annex I, and the construction of the straight lines connecting those points.
- 75 The Commission recommends that Norway proceeds to establish the outer limits of the continental shelf in respect of Bouvetøya from fixed point BO-1 to fixed point BO-541 accordingly (Figure 19).

ANNEX I: TABLES OF COORDINATES, FOOT OF CONTINENTAL SLOPE POINTS AND OTHER INFORMATION RELATED TO THE ESTABLISHMENT OF THE OUTER EDGE OF THE CONTINENTAL MARGIN BEYOND 200 M (TABLE 1) AND THE DELINEATION OF THE OUTER LIMITS OF THE CONTINENTAL SHELF BEYOND 200 M (TABLE 2) AS RECOMMENDED BY THE COMMISSION, BASED ON THE SUBMISSION BY NORWAY IN RESPECT OF BOUVETØYA AND DRONNING MAUD LAND MADE ON 4 MAY 2009

Table 1. Coordinates for the foot of the continental slope points (table constructed from document NOR1-DOC-19-17-11-2015 Revised, provided by Norway on 2 December 2015)

FOS Point	Bathymetric Profile	Latitude	Longitude
FOS 1	I1176	54.106670° S	8.037684° E
FOS 2	I1176	53.902583° S	8.480985° E
FOS 3	I1176	53.286506° S	9.338267° E
FOS 4	CH115L03	52.325666° S	10.989513° E
FOS 5	I1176	51.708096° S	12.136216° E
FOS 6	C1314	51.241699° S	13.169299° E
FOS 14	Compiled Agulhas Shaka NE	50.484881° S	14.417373° E
FOS 7	KN162L09	50.255699° S	13.737500° E
FOS 8	I1176	51.232791° S	12.385652° E
FOS 9	CH115L03	51.841138° S	11.113745° E
FOS A2107L06 A	A2107L06	52.292232° S	9.361552° E
FOS ANTV3 D	ANTV3	52.371905° S	8.026294° E
FOS 11	CH115L03	52.394435° S	7.051506° E
FOS 12	ANTIV3	52.576690° S	5.307583° E

Table 2. Coordinates for the outer limits of the continental shelf fixed points beyond 200 M (provided by Norway on 3 March 2016)

ECS	Latitude	Longitude	Latitude			Latitude Longitude Article 76 provision		Article 76 provision		ce from us point	
Point	Degrees	Degrees	Deg.	Min.	Sec.	Deg.	Min.	Sec.	invoked	Naut. miles (M)	meters
BO-1	-54.880674	9.120891	-54	52	50.43	9	7	15.21	Art. 76.4(a)(ii):FOS+60 M, 200 M	0	0
BO-2	-54.699958	9.508032	-54	41	59.85	9	30	28.91	Art. 76.4(a)(ii):FOS+60 M	17.286	32014
BO-3	-54.694877	9.519403	-54	41	41.56	9	31	9.85	Art. 76.4(a)(ii):FOS+60 M	0.5	926
BO-4	-54.689739	9.530697	-54	41	23.06	9	31	50.51	Art. 76.4(a)(ii):FOS+60 M	0.5	926

ECS	Latitude	Longitude		Latitud	le	ı	_ongitu	de	Article 76 provision		ce from us point
Point	Degrees	Degrees	Deg.	Min.	Sec.	Deg.	Min.	Sec.	invoked	Naut. miles (M)	meters
BO-5	-54.684547	9.541915	-54	41	4.37	9	32	30.89	Art. 76.4(a)(ii):FOS+60 M	0.5	926
BO-6	-54.679299	9.553054	-54	40	45.48	9	33	11.00	Art. 76.4(a)(ii):FOS+60 M	0.5	926
BO-7	-54.673996	9.564115	-54	40	26.39	9	33	50.81	Art. 76.4(a)(ii):FOS+60 M	0.5	926
BO-8	-54.668640	9.575096	-54	40	7.10	9	34	30.35	Art. 76.4(a)(ii):FOS+60 M	0.5	926
BO-9	-54.663229	9.585997	-54	39	47.63	9	35	9.59	Art. 76.4(a)(ii):FOS+60 M	0.5	926
BO-10	-54.657766	9.596817	-54	39	27.96	9	35	48.54	Art. 76.4(a)(ii):FOS+60 M	0.5	926
BO-11	-54.652249	9.607555	-54	39	8.10	9	36	27.20	Art. 76.4(a)(ii):FOS+60 M	0.5	926
BO-12	-54.646679	9.618211	-54	38	48.05	9	37	5.56	Art. 76.4(a)(ii):FOS+60 M	0.5	926
BO-13	-54.641058	9.628783	-54	38	27.81	9	37	43.62	Art. 76.4(a)(ii):FOS+60 M	0.5	926
BO-14	-54.635384	9.639271	-54	38	7.38	9	38	21.38	Art. 76.4(a)(ii):FOS+60 M	0.5	926
BO-15	-54.629659	9.649674	-54	37	46.77	9	38	58.83	Art. 76.4(a)(ii):FOS+60 M	0.5	926
BO-16	-54.623883	9.659992	-54	37	25.98	9	39	35.97	Art. 76.4(a)(ii):FOS+60 M	0.5	926
BO-17	-54.618057	9.670224	-54	37	5.00	9	40	12.81	Art. 76.4(a)(ii):FOS+60 M	0.5	926
BO-18	-54.612180	9.680368	-54	36	43.85	9	40	49.33	Art. 76.4(a)(ii):FOS+60 M	0.5	926
BO-19	-54.606254	9.690425	-54	36	22.51	9	41	25.53	Art. 76.4(a)(ii):FOS+60 M	0.5	926
BO-20	-54.600278	9.700394	-54	36	1.00	9	42	1.42	Art. 76.4(a)(ii):FOS+60 M	0.5	926
BO-21	-54.594254	9.710274	-54	35	39.31	9	42	36.99	Art. 76.4(a)(ii):FOS+60 M	0.5	926
BO-22	-54.588181	9.720064	-54	35	17.45	9	43	12.23	Art. 76.4(a)(ii):FOS+60 M	0.5	926
BO-23	-54.582060	9.729763	-54	34	55.42	9	43	47.15	Art. 76.4(a)(ii):FOS+60 M	0.5	926
BO-24	-54.575892	9.739372	-54	34	33.21	9	44	21.74	Art. 76.4(a)(ii):FOS+60 M	0.5	926
BO-25	-54.569677	9.748888	-54	34	10.84	9	44	56.00	Art. 76.4(a)(ii):FOS+60 M	0.5	926
BO-26	-54.563415	9.758313	-54	33	48.29	9	45	29.93	Art. 76.4(a)(ii):FOS+60 M	0.5	926
BO-27	-54.557107	9.767644	-54	33	25.58	9	46	3.52	Art. 76.4(a)(ii):FOS+60 M	0.5	926
BO-28	-54.550753	9.776882	-54	33	2.71	9	46	36.78	Art. 76.4(a)(ii):FOS+60 M	0.5	926
BO-29	-54.544354	9.786026	-54	32	39.67	9	47	9.69	Art. 76.4(a)(ii):FOS+60 M	0.5	926
BO-30	-54.537910	9.795074	-54	32	16.48	9	47	42.27	Art. 76.4(a)(ii):FOS+60 M	0.5	926
BO-31	-53.908542	10.651154	-53	54	30.75	10	39	4.15	Art. 76.4(a)(ii):FOS+60 M	48.371	89583
BO-32	-53.901965	10.659782	-53	54	7.08	10	39	35.22	Art. 76.4(a)(ii):FOS+60 M	0.5	926
BO-33	-53.895345	10.668315	-53	53	43.24	10	40	5.93	Art. 76.4(a)(ii):FOS+60 M	0.5	926
BO-34	-53.888683	10.676751	-53	53	19.26	10	40	36.30	Art. 76.4(a)(ii):FOS+60 M	0.5	926
BO-35	-53.881979	10.685090	-53	52	55.13	10	41	6.32	Art. 76.4(a)(ii):FOS+60 M	0.5	926
BO-36	-53.875234	10.693332	-53	52	30.84	10	41	35.99	Art. 76.4(a)(ii):FOS+60 M	0.5	926
BO-37	-53.868448	10.701476	-53	52	6.41	10	42	5.31	Art. 76.4(a)(ii):FOS+60 M	0.5	926
BO-38	-53.861621	10.709521	-53	51	41.83	10	42	34.27	Art. 76.4(a)(ii):FOS+60 M	0.5	926
BO-39	-53.854754	10.717467	-53	51	17.11	10	43	2.88	Art. 76.4(a)(ii):FOS+60 M	0.5	926

ECS	Latitude	Longitude		Latitud	le	L	ongitu-	de	Article 76 provision		ce from
Point	Degrees	Degrees	Deg.	Min.	Sec.	Deg.	Min.	Sec.	invoked	Naut. miles (M)	meters
BO-40	-53.847848	10.725313	-53	50	52.25	10	43	31.13	Art. 76.4(a)(ii):FOS+60 M	0.5	926
BO-41	-53.840903	10.733059	-53	50	27.25	10	43	59.01	Art. 76.4(a)(ii):FOS+60 M	0.5	926
BO-42	-53.833920	10.740705	-53	50	2.11	10	44	26.54	Art. 76.4(a)(ii):FOS+60 M	0.5	926
BO-43	-53.141459	11.938197	-53	8	29.25	11	56	17.51	Art. 76.4(a)(ii):FOS+60 M	59.779	110711
BO-44	-53.136587	11.949414	-53	8	11.71	11	56	57.89	Art. 76.4(a)(ii):FOS+60 M	0.5	926
BO-45	-53.131658	11.960561	-53	7	53.97	11	57	38.02	Art. 76.4(a)(ii):FOS+60 M	0.5	926
BO-46	-53.126672	11.971637	-53	7	36.02	11	58	17.89	Art. 76.4(a)(ii):FOS+60 M	0.5	926
BO-47	-53.121630	11.982640	-53	7	17.87	11	58	57.50	Art. 76.4(a)(ii):FOS+60 M	0.5	926
BO-48	-53.116532	11.993571	-53	6	59.51	11	59	36.85	Art. 76.4(a)(ii):FOS+60 M	0.5	926
BO-49	-53.111378	12.004428	-53	6	40.96	12	0	15.94	Art. 76.4(a)(ii):FOS+60 M	0.5	926
BO-50	-53.106169	12.015211	-53	6	22.21	12	0	54.76	Art. 76.4(a)(ii):FOS+60 M	0.5	926
BO-51	-53.100905	12.025918	-53	6	3.26	12	1	33.31	Art. 76.4(a)(ii):FOS+60 M	0.5	926
BO-52	-53.095587	12.036550	-53	5	44.11	12	2	11.58	Art. 76.4(a)(ii):FOS+60 M	0.5	926
BO-53	-53.090215	12.047105	-53	5	24.77	12	2	49.58	Art. 76.4(a)(ii):FOS+60 M	0.5	926
BO-54	-53.084789	12.057583	-53	5	5.24	12	3	27.30	Art. 76.4(a)(ii):FOS+60 M	0.5	926
BO-55	-53.079309	12.067982	-53	4	45.51	12	4	4.74	Art. 76.4(a)(ii):FOS+60 M	0.5	926
BO-56	-52.473286	13.178066	-52	28	23.83	13	10	41.04	Art. 76.4(a)(ii):FOS+60 M	54.425	100795
BO-57	-52.045448	14.122226	-52	2	43.61	14	7	20.01	Art. 76.4(a)(ii):FOS+60 M	43.272	80140
BO-58	-52.040436	14.133000	-52	2	25.57	14	7	58.80	Art. 76.4(a)(ii):FOS+60 M	0.5	926
BO-59	-52.035368	14.143704	-52	2	7.32	14	8	37.33	Art. 76.4(a)(ii):FOS+60 M	0.5	926
BO-60	-52.030244	14.154336	-52	1	48.88	14	9	15.61	Art. 76.4(a)(ii):FOS+60 M	0.5	926
BO-61	-52.025064	14.164896	-52	1	30.23	14	9	53.63	Art. 76.4(a)(ii):FOS+60 M	0.5	926
BO-62	-52.019830	14.175384	-52	1	11.39	14	10	31.38	Art. 76.4(a)(ii):FOS+60 M	0.5	926
BO-63	-52.014540	14.185798	-52	0	52.35	14	11	8.87	Art. 76.4(a)(ii):FOS+60 M	0.5	926
BO-64	-52.009197	14.196137	-52	0	33.11	14	11	46.09	Art. 76.4(a)(ii):FOS+60 M	0.5	926
BO-65	-52.003800	14.206402	-52	0	13.68	14	12	23.05	Art. 76.4(a)(ii):FOS+60 M	0.5	926
BO-66	-51.998349	14.216591	-51	59	54.06	14	12	59.73	Art. 76.4(a)(ii):FOS+60 M	0.5	926
BO-67	-51.992845	14.226704	-51	59	34.24	14	13	36.13	Art. 76.4(a)(ii):FOS+60 M	0.5	926
BO-68	-51.987289	14.236739	-51	59	14.24	14	14	12.26	Art. 76.4(a)(ii):FOS+60 M	0.5	926
BO-69	-51.981680	14.246697	-51	58	54.05	14	14	48.11	Art. 76.4(a)(ii):FOS+60 M	0.5	926
BO-70	-51.976019	14.256576	-51	58	33.67	14	15	23.67	Art. 76.4(a)(ii):FOS+60 M	0.5	926
BO-71	-51.970307	14.266376	-51	58	13.10	14	15	58.95	Art. 76.4(a)(ii):FOS+60 M	0.5	926
BO-72	-51.964544	14.276096	-51	57	52.36	14	16	33.94	Art. 76.4(a)(ii):FOS+60 M	0.5	926
BO-73	-51.958730	14.285735	-51	57	31.43	14	17	8.65	Art. 76.4(a)(ii):FOS+60 M	0.5	926
BO-74	-51.952866	14.295293	-51	57	10.32	14	17	43.06	Art. 76.4(a)(ii):FOS+60 M	0.5	926

ECS	Latitude	Longitude		Latitud	le	L	_ongitu	de	Article 76 provision		ce from us point
Point	Degrees	Degrees	Deg.	Min.	Sec.	Deg.	Min.	Sec.	invoked	Naut. miles (M)	meters
BO-75	-51.946952	14.304769	-51	56	49.03	14	18	17.17	Art. 76.4(a)(ii):FOS+60 M	0.5	926
BO-76	-51.940989	14.314163	-51	56	27.56	14	18	50.99	Art. 76.4(a)(ii):FOS+60 M	0.5	926
BO-77	-51.934977	14.323473	-51	56	5.92	14	19	24.50	Art. 76.4(a)(ii):FOS+60 M	0.5	926
BO-78	-51.928916	14.332700	-51	55	44.10	14	19	57.72	Art. 76.4(a)(ii):FOS+60 M	0.5	926
BO-79	-51.232524	15.463985	-51	13	57.08	15	27	50.35	Art. 76.4(a)(ii):FOS+60 M	59.523	110237
BO-80	-51.226933	15.473807	-51	13	36.96	15	28	25.71	Art. 76.4(a)(ii):FOS+60 M	0.5	926
BO-81	-51.221291	15.483553	-51	13	16.65	15	29	0.79	Art. 76.4(a)(ii):FOS+60 M	0.5	926
BO-82	-51.215598	15.493220	-51	12	56.15	15	29	35.59	Art. 76.4(a)(ii):FOS+60 M	0.5	926
BO-83	-51.209853	15.502810	-51	12	35.47	15	30	10.11	Art. 76.4(a)(ii):FOS+60 M	0.5	926
BO-84	-51.204057	15.512320	-51	12	14.61	15	30	44.35	Art. 76.4(a)(ii):FOS+60 M	0.5	926
BO-85	-51.198211	15.521751	-51	11	53.56	15	31	18.30	Art. 76.4(a)(ii):FOS+60 M	0.5	926
BO-86	-51.192315	15.531101	-51	11	32.34	15	31	51.96	Art. 76.4(a)(ii):FOS+60 M	0.5	926
BO-87	-51.186370	15.540371	-51	11	10.93	15	32	25.34	Art. 76.4(a)(ii):FOS+60 M	0.5	926
BO-88	-51.180376	15.549559	-51	10	49.35	15	32	58.41	Art. 76.4(a)(ii):FOS+60 M	0.5	926
BO-89	-51.174333	15.558665	-51	10	27.60	15	33	31.19	Art. 76.4(a)(ii):FOS+60 M	0.5	926
BO-90	-51.168241	15.567688	-51	10	5.67	15	34	3.68	Art. 76.4(a)(ii):FOS+60 M	0.5	926
BO-91	-51.162102	15.576628	-51	9	43.57	15	34	35.86	Art. 76.4(a)(ii):FOS+60 M	0.5	926
BO-92	-51.155916	15.585484	-51	9	21.30	15	35	7.74	Art. 76.4(a)(ii):FOS+60 M	0.5	926
BO-93	-51.149683	15.594255	-51	8	58.86	15	35	39.32	Art. 76.4(a)(ii):FOS+60 M	0.5	926
BO-94	-51.143403	15.602941	-51	8	36.25	15	36	10.59	Art. 76.4(a)(ii):FOS+60 M	0.5	926
BO-95	-51.137078	15.611541	-51	8	13.48	15	36	41.55	Art. 76.4(a)(ii):FOS+60 M	0.5	926
BO-96	-51.130707	15.620054	-51	7	50.54	15	37	12.19	Art. 76.4(a)(ii):FOS+60 M	0.5	926
BO-97	-51.124291	15.628481	-51	7	27.45	15	37	42.53	Art. 76.4(a)(ii):FOS+60 M	0.5	926
BO-98	-51.117830	15.636820	-51	7	4.19	15	38	12.55	Art. 76.4(a)(ii):FOS+60 M	0.5	926
BO-99	-51.111325	15.645070	-51	6	40.77	15	38	42.25	Art. 76.4(a)(ii):FOS+60 M	0.5	926
BO-100	-51.104777	15.653233	-51	6	17.20	15	39	11.64	Art. 76.4(a)(ii):FOS+60 M	0.5	926
BO-101	-51.098186	15.661305	-51	5	53.47	15	39	40.70	Art. 76.4(a)(ii):FOS+60 M	0.5	926
BO-102	-51.091551	15.669288	-51	5	29.59	15	40	9.44	Art. 76.4(a)(ii):FOS+60 M	0.5	926
BO-103	-51.084875	15.677181	-51	5	5.55	15	40	37.85	Art. 76.4(a)(ii):FOS+60 M	0.5	926
BO-104	-51.078157	15.684983	-51	4	41.37	15	41	5.94	Art. 76.4(a)(ii):FOS+60 M	0.5	926
BO-105	-51.071398	15.692693	-51	4	17.03	15	41	33.70	Art. 76.4(a)(ii):FOS+60 M	0.5	926
BO-106	-51.064598	15.700312	-51	3	52.55	15	42	1.12	Art. 76.4(a)(ii):FOS+60 M	0.5	926
BO-107	-51.057757	15.707838	-51	3	27.93	15	42	28.22	Art. 76.4(a)(ii):FOS+60 M	0.5	926
BO-108	-51.050877	15.715271	-51	3	3.16	15	42	54.98	Art. 76.4(a)(ii):FOS+60 M	0.5	926
BO-109	-51.043958	15.722611	-51	2	38.25	15	43	21.40	Art. 76.4(a)(ii):FOS+60 M	0.5	926

ECS	Latitude	Longitude		Latitud	le	L	_ongitu	de	Article 76 provision		ce from
Point	Degrees	Degrees	Deg.	Min.	Sec.	Deg.	Min.	Sec.	invoked	Naut. miles (M)	meters
BO-110	-51.037000	15.729857	-51	2	13.20	15	43	47.49	Art. 76.4(a)(ii):FOS+60 M	0.5	926
BO-111	-51.030003	15.737009	-51	1	48.01	15	44	13.23	Art. 76.4(a)(ii):FOS+60 M	0.5	926
BO-112	-51.022969	15.744065	-51	1	22.69	15	44	38.63	Art. 76.4(a)(ii):FOS+60 M	0.5	926
BO-113	-51.015898	15.751027	-51	0	57.23	15	45	3.70	Art. 76.4(a)(ii):FOS+60 M	0.5	926
BO-114	-51.008790	15.757892	-51	0	31.64	15	45	28.41	Art. 76.4(a)(ii):FOS+60 M	0.5	926
BO-115	-51.001645	15.764662	-51	0	5.92	15	45	52.78	Art. 76.4(a)(ii):FOS+60 M	0.5	926
BO-116	-50.994465	15.771334	-50	59	40.07	15	46	16.80	Art. 76.4(a)(ii):FOS+60 M	0.5	926
BO-117	-50.987250	15.777910	-50	59	14.10	15	46	40.48	Art. 76.4(a)(ii):FOS+60 M	0.5	926
BO-118	-50.980000	15.784388	-50	58	48.00	15	47	3.80	Art. 76.4(a)(ii):FOS+60 M	0.5	926
BO-119	-50.972715	15.790768	-50	58	21.78	15	47	26.77	Art. 76.4(a)(ii):FOS+60 M	0.5	926
BO-120	-50.965397	15.797050	-50	57	55.43	15	47	49.38	Art. 76.4(a)(ii):FOS+60 M	0.5	926
BO-121	-50.958046	15.803233	-50	57	28.97	15	48	11.64	Art. 76.4(a)(ii):FOS+60 M	0.5	926
BO-122	-50.950663	15.809317	-50	57	2.39	15	48	33.54	Art. 76.4(a)(ii):FOS+60 M	0.5	926
BO-123	-50.943247	15.815302	-50	56	35.69	15	48	55.09	Art. 76.4(a)(ii):FOS+60 M	0.5	926
BO-124	-50.935800	15.821186	-50	56	8.88	15	49	16.27	Art. 76.4(a)(ii):FOS+60 M	0.5	926
BO-125	-50.928321	15.826971	-50	55	41.96	15	49	37.09	Art. 76.4(a)(ii):FOS+60 M	0.5	926
BO-126	-50.920813	15.832654	-50	55	14.93	15	49	57.56	Art. 76.4(a)(ii):FOS+60 M	0.5	926
BO-127	-50.913274	15.838237	-50	54	47.79	15	50	17.65	Art. 76.4(a)(ii):FOS+60 M	0.5	926
BO-128	-50.905706	15.843718	-50	54	20.54	15	50	37.39	Art. 76.4(a)(ii):FOS+60 M	0.5	926
BO-129	-50.898109	15.849098	-50	53	53.19	15	50	56.75	Art. 76.4(a)(ii):FOS+60 M	0.5	926
BO-130	-50.890483	15.854376	-50	53	25.74	15	51	15.75	Art. 76.4(a)(ii):FOS+60 M	0.5	926
BO-131	-50.882830	15.859551	-50	52	58.19	15	51	34.38	Art. 76.4(a)(ii):FOS+60 M	0.5	926
BO-132	-50.875150	15.864623	-50	52	30.54	15	51	52.64	Art. 76.4(a)(ii):FOS+60 M	0.5	926
BO-133	-50.867443	15.869593	-50	52	2.79	15	52	10.53	Art. 76.4(a)(ii):FOS+60 M	0.5	926
BO-134	-50.859709	15.874459	-50	51	34.95	15	52	28.05	Art. 76.4(a)(ii):FOS+60 M	0.5	926
BO-135	-50.851951	15.879222	-50	51	7.02	15	52	45.20	Art. 76.4(a)(ii):FOS+60 M	0.5	926
BO-136	-50.844167	15.883881	-50	50	39.00	15	53	1.97	Art. 76.4(a)(ii):FOS+60 M	0.5	926
BO-137	-50.836358	15.888435	-50	50	10.89	15	53	18.37	Art. 76.4(a)(ii):FOS+60 M	0.5	926
BO-138	-50.828526	15.892886	-50	49	42.69	15	53	34.39	Art. 76.4(a)(ii):FOS+60 M	0.5	926
BO-139	-50.820670	15.897231	-50	49	14.41	15	53	50.03	Art. 76.4(a)(ii):FOS+60 M	0.5	926
BO-140	-50.812792	15.901472	-50	48	46.05	15	54	5.30	Art. 76.4(a)(ii):FOS+60 M	0.5	926
BO-141	-50.804891	15.905608	-50	48	17.61	15	54	20.19	Art. 76.4(a)(ii):FOS+60 M	0.5	926
BO-142	-50.796968	15.909638	-50	47	49.09	15	54	34.70	Art. 76.4(a)(ii):FOS+60 M	0.5	926
BO-143	-50.789025	15.913562	-50	47	20.49	15	54	48.82	Art. 76.4(a)(ii):FOS+60 M	0.5	926
BO-144	-50.781060	15.917381	-50	46	51.82	15	55	2.57	Art. 76.4(a)(ii):FOS+60 M	0.5	926

ECS	Latitude	Longitude		Latitud	le	L	_ongitu	de	Article 76 provision		ce from us point
Point	Degrees	Degrees	Deg.	Min.	Sec.	Deg.	Min.	Sec.	invoked	Naut. miles (M)	meters
BO-145	-50.773076	15.921093	-50	46	23.07	15	55	15.94	Art. 76.4(a)(ii):FOS+60 M	0.5	926
BO-146	-50.765072	15.924700	-50	45	54.26	15	55	28.92	Art. 76.4(a)(ii):FOS+60 M	0.5	926
BO-147	-50.757050	15.928199	-50	45	25.38	15	55	41.52	Art. 76.4(a)(ii):FOS+60 M	0.5	926
BO-148	-50.749009	15.931592	-50	44	56.43	15	55	53.73	Art. 76.4(a)(ii):FOS+60 M	0.5	926
BO-149	-50.740950	15.934878	-50	44	27.42	15	56	5.56	Art. 76.4(a)(ii):FOS+60 M	0.5	926
BO-150	-50.732874	15.938058	-50	43	58.35	15	56	17.01	Art. 76.4(a)(ii):FOS+60 M	0.5	926
BO-151	-50.724782	15.941129	-50	43	29.21	15	56	28.07	Art. 76.4(a)(ii):FOS+60 M	0.5	926
BO-152	-50.716673	15.944094	-50	43	0.02	15	56	38.74	Art. 76.4(a)(ii):FOS+60 M	0.5	926
BO-153	-50.708549	15.946951	-50	42	30.78	15	56	49.02	Art. 76.4(a)(ii):FOS+60 M	0.5	926
BO-154	-50.700410	15.949700	-50	42	1.48	15	56	58.92	Art. 76.4(a)(ii):FOS+60 M	0.5	926
BO-155	-50.692257	15.952342	-50	41	32.12	15	57	8.43	Art. 76.4(a)(ii):FOS+60 M	0.5	926
BO-156	-50.684089	15.954875	-50	41	2.72	15	57	17.55	Art. 76.4(a)(ii):FOS+60 M	0.5	926
BO-157	-50.675909	15.957301	-50	40	33.27	15	57	26.28	Art. 76.4(a)(ii):FOS+60 M	0.5	926
BO-158	-50.667716	15.959618	-50	40	3.78	15	57	34.63	Art. 76.4(a)(ii):FOS+60 M	0.5	926
BO-159	-50.659511	15.961827	-50	39	34.24	15	57	42.58	Art. 76.4(a)(ii):FOS+60 M	0.5	926
BO-160	-50.651295	15.963928	-50	39	4.66	15	57	50.14	Art. 76.4(a)(ii):FOS+60 M	0.5	926
BO-161	-50.643068	15.965920	-50	38	35.04	15	57	57.31	Art. 76.4(a)(ii):FOS+60 M	0.5	926
BO-162	-50.634830	15.967804	-50	38	5.39	15	58	4.09	Art. 76.4(a)(ii):FOS+60 M	0.5	926
BO-163	-50.626583	15.969578	-50	37	35.70	15	58	10.48	Art. 76.4(a)(ii):FOS+60 M	0.5	926
BO-164	-50.618326	15.971245	-50	37	5.97	15	58	16.48	Art. 76.4(a)(ii):FOS+60 M	0.5	926
BO-165	-50.610061	15.972802	-50	36	36.22	15	58	22.09	Art. 76.4(a)(ii):FOS+60 M	0.5	926
BO-166	-50.601788	15.974251	-50	36	6.44	15	58	27.30	Art. 76.4(a)(ii):FOS+60 M	0.5	926
BO-167	-50.593507	15.975591	-50	35	36.63	15	58	32.13	Art. 76.4(a)(ii):FOS+60 M	0.5	926
BO-168	-50.585220	15.976822	-50	35	6.79	15	58	36.56	Art. 76.4(a)(ii):FOS+60 M	0.5	926
BO-169	-50.576927	15.977944	-50	34	36.94	15	58	40.60	Art. 76.4(a)(ii):FOS+60 M	0.5	926
BO-170	-50.568627	15.978957	-50	34	7.06	15	58	44.24	Art. 76.4(a)(ii):FOS+60 M	0.5	926
BO-171	-50.560323	15.979861	-50	33	37.16	15	58	47.50	Art. 76.4(a)(ii):FOS+60 M	0.5	926
BO-172	-50.552014	15.980656	-50	33	7.25	15	58	50.36	Art. 76.4(a)(ii):FOS+60 M	0.5	926
BO-173	-50.543701	15.981342	-50	32	37.32	15	58	52.83	Art. 76.4(a)(ii):FOS+60 M	0.5	926
BO-174	-50.535385	15.981920	-50	32	7.39	15	58	54.91	Art. 76.4(a)(ii):FOS+60 M	0.5	926
BO-175	-50.527066	15.982388	-50	31	37.44	15	58	56.60	Art. 76.4(a)(ii):FOS+60 M	0.5	926
BO-176	-50.518744	15.982748	-50	31	7.48	15	58	57.89	Art. 76.4(a)(ii):FOS+60 M	0.5	926
BO-177	-50.510422	15.982998	-50	30	37.52	15	58	58.79	Art. 76.4(a)(ii):FOS+60 M	0.5	926
BO-178	-50.502098	15.983140	-50	30	7.55	15	58	59.30	Art. 76.4(a)(ii):FOS+60 M	0.5	926
BO-179	-50.493773	15.983173	-50	29	37.58	15	58	59.42	Art. 76.4(a)(ii):FOS+60 M	0.5	926

ECS	Latitude	Longitude		Latitud	le	I	_ongitu	de	Article 76 provision		ce from us point
Point	Degrees	Degrees	Deg.	Min.	Sec.	Deg.	Min.	Sec.	invoked	Naut. miles (M)	meters
BO-180	-50.485449	15.983097	-50	29	7.62	15	58	59.15	Art. 76.4(a)(ii):FOS+60 M	0.5	926
BO-181	-50.477125	15.982913	-50	28	37.65	15	58	58.49	Art. 76.4(a)(ii):FOS+60 M	0.5	926
BO-182	-50.468803	15.982620	-50	28	7.69	15	58	57.43	Art. 76.4(a)(ii):FOS+60 M	0.5	926
BO-183	-50.460482	15.982218	-50	27	37.74	15	58	55.98	Art. 76.4(a)(ii):FOS+60 M	0.5	926
BO-184	-50.452164	15.981708	-50	27	7.79	15	58	54.15	Art. 76.4(a)(ii):FOS+60 M	0.5	926
BO-185	-50.443849	15.981090	-50	26	37.86	15	58	51.92	Art. 76.4(a)(ii):FOS+60 M	0.5	926
BO-186	-50.435537	15.980363	-50	26	7.93	15	58	49.31	Art. 76.4(a)(ii):FOS+60 M	0.5	926
BO-187	-50.427230	15.979528	-50	25	38.03	15	58	46.30	Art. 76.4(a)(ii):FOS+60 M	0.5	926
BO-188	-50.418927	15.978586	-50	25	8.14	15	58	42.91	Art. 76.4(a)(ii):FOS+60 M	0.5	926
BO-189	-50.410630	15.977535	-50	24	38.27	15	58	39.13	Art. 76.4(a)(ii):FOS+60 M	0.5	926
BO-190	-50.402338	15.976377	-50	24	8.42	15	58	34.96	Art. 76.4(a)(ii):FOS+60 M	0.5	926
BO-191	-50.394053	15.975110	-50	23	38.59	15	58	30.40	Art. 76.4(a)(ii):FOS+60 M	0.5	926
BO-192	-50.385775	15.973737	-50	23	8.79	15	58	25.45	Art. 76.4(a)(ii):FOS+60 M	0.5	926
BO-193	-50.377504	15.972256	-50	22	39.02	15	58	20.12	Art. 76.4(a)(ii):FOS+60 M	0.5	926
BO-194	-50.369242	15.970668	-50	22	9.27	15	58	14.40	Art. 76.4(a)(ii):FOS+60 M	0.5	926
BO-195	-50.360988	15.968973	-50	21	39.56	15	58	8.30	Art. 76.4(a)(ii):FOS+60 M	0.5	926
BO-196	-50.352744	15.967171	-50	21	9.88	15	58	1.82	Art. 76.4(a)(ii):FOS+60 M	0.5	926
BO-197	-50.344509	15.965262	-50	20	40.23	15	57	54.94	Art. 76.4(a)(ii):FOS+60 M	0.5	926
BO-198	-50.336285	15.963247	-50	20	10.63	15	57	47.69	Art. 76.4(a)(ii):FOS+60 M	0.5	926
BO-199	-50.328072	15.961126	-50	19	41.06	15	57	40.05	Art. 76.4(a)(ii):FOS+60 M	0.5	926
BO-200	-50.319870	15.958899	-50	19	11.53	15	57	32.03	Art. 76.4(a)(ii):FOS+60 M	0.5	926
BO-201	-50.311681	15.956565	-50	18	42.05	15	57	23.64	Art. 76.4(a)(ii):FOS+60 M	0.5	926
BO-202	-50.303504	15.954126	-50	18	12.61	15	57	14.85	Art. 76.4(a)(ii):FOS+60 M	0.5	926
BO-203	-50.295340	15.951582	-50	17	43.22	15	57	5.69	Art. 76.4(a)(ii):FOS+60 M	0.5	926
BO-204	-50.287190	15.948932	-50	17	13.88	15	56	56.16	Art. 76.4(a)(ii):FOS+60 M	0.5	926
BO-205	-50.279055	15.946178	-50	16	44.60	15	56	46.24	Art. 76.4(a)(ii):FOS+60 M	0.5	926
BO-206	-50.270934	15.943318	-50	16	15.36	15	56	35.95	Art. 76.4(a)(ii):FOS+60 M	0.5	926
BO-207	-50.262829	15.940355	-50	15	46.18	15	56	25.28	Art. 76.4(a)(ii):FOS+60 M	0.5	926
BO-208	-50.254740	15.937286	-50	15	17.06	15	56	14.23	Art. 76.4(a)(ii):FOS+60 M	0.5	926
BO-209	-50.246667	15.934114	-50	14	48.00	15	56	2.81	Art. 76.4(a)(ii):FOS+60 M	0.5	926
BO-210	-50.238612	15.930839	-50	14	19.00	15	55	51.02	Art. 76.4(a)(ii):FOS+60 M	0.5	926
BO-211	-50.230574	15.927460	-50	13	50.07	15	55	38.85	Art. 76.4(a)(ii):FOS+60 M	0.5	926
BO-212	-50.222555	15.923977	-50	13	21.20	15	55	26.32	Art. 76.4(a)(ii):FOS+60 M	0.5	926
BO-213	-50.214554	15.920392	-50	12	52.39	15	55	13.41	Art. 76.4(a)(ii):FOS+60 M	0.5	926
BO-214	-50.206573	15.916705	-50	12	23.66	15	55	0.14	Art. 76.4(a)(ii):FOS+60 M	0.5	926

ECS	Latitude	Longitude		Latitud	le	L	ongitu-	de	Article 76 provision		ce from
Point	Degrees	Degrees	Deg.	Min.	Sec.	Deg.	Min.	Sec.	invoked	Naut. miles (M)	meters
BO-215	-50.198611	15.912915	-50	11	55.00	15	54	46.49	Art. 76.4(a)(ii):FOS+60 M	0.5	926
BO-216	-50.190670	15.909023	-50	11	26.41	15	54	32.48	Art. 76.4(a)(ii):FOS+60 M	0.5	926
BO-217	-50.182750	15.905029	-50	10	57.90	15	54	18.11	Art. 76.4(a)(ii):FOS+60 M	0.5	926
BO-218	-50.174851	15.900934	-50	10	29.46	15	54	3.36	Art. 76.4(a)(ii):FOS+60 M	0.5	926
BO-219	-50.166974	15.896739	-50	10	1.11	15	53	48.26	Art. 76.4(a)(ii):FOS+60 M	0.5	926
BO-220	-50.159120	15.892442	-50	9	32.83	15	53	32.79	Art. 76.4(a)(ii):FOS+60 M	0.5	926
BO-221	-50.151289	15.888045	-50	9	4.64	15	53	16.96	Art. 76.4(a)(ii):FOS+60 M	0.5	926
BO-222	-50.143482	15.883549	-50	8	36.53	15	53	0.78	Art. 76.4(a)(ii):FOS+60 M	0.5	926
BO-223	-50.135699	15.878953	-50	8	8.51	15	52	44.23	Art. 76.4(a)(ii):FOS+60 M	0.5	926
BO-224	-50.127940	15.874257	-50	7	40.58	15	52	27.33	Art. 76.4(a)(ii):FOS+60 M	0.5	926
BO-225	-50.120207	15.869463	-50	7	12.74	15	52	10.07	Art. 76.4(a)(ii):FOS+60 M	0.5	926
BO-226	-50.112499	15.864570	-50	6	45.00	15	51	52.45	Art. 76.4(a)(ii):FOS+60 M	0.5	926
BO-227	-50.104818	15.859579	-50	6	17.34	15	51	34.48	Art. 76.4(a)(ii):FOS+60 M	0.5	926
BO-228	-50.097163	15.854490	-50	5	49.79	15	51	16.16	Art. 76.4(a)(ii):FOS+60 M	0.5	926
BO-229	-50.089536	15.849304	-50	5	22.33	15	50	57.49	Art. 76.4(a)(ii):FOS+60 M	0.5	926
BO-230	-50.081936	15.844021	-50	4	54.97	15	50	38.48	Art. 76.4(a)(ii):FOS+60 M	0.5	926
BO-231	-50.074365	15.838641	-50	4	27.71	15	50	19.11	Art. 76.4(a)(ii):FOS+60 M	0.5	926
BO-232	-50.066823	15.833166	-50	4	0.56	15	49	59.40	Art. 76.4(a)(ii):FOS+60 M	0.5	926
BO-233	-50.059310	15.827594	-50	3	33.52	15	49	39.34	Art. 76.4(a)(ii):FOS+60 M	0.5	926
BO-234	-50.051827	15.821928	-50	3	6.58	15	49	18.94	Art. 76.4(a)(ii):FOS+60 M	0.5	926
BO-235	-50.044374	15.816166	-50	2	39.75	15	48	58.20	Art. 76.4(a)(ii):FOS+60 M	0.5	926
BO-236	-50.036952	15.810310	-50	2	13.03	15	48	37.12	Art. 76.4(a)(ii):FOS+60 M	0.5	926
BO-237	-50.029562	15.804360	-50	1	46.42	15	48	15.70	Art. 76.4(a)(ii):FOS+60 M	0.5	926
BO-238	-50.022203	15.798317	-50	1	19.93	15	47	53.94	Art. 76.4(a)(ii):FOS+60 M	0.5	926
BO-239	-50.014877	15.792180	-50	0	53.56	15	47	31.85	Art. 76.4(a)(ii):FOS+60 M	0.5	926
BO-240	-50.007584	15.785951	-50	0	27.30	15	47	9.42	Art. 76.4(a)(ii):FOS+60 M	0.5	926
BO-241	-50.000324	15.779629	-50	0	1.17	15	46	46.66	Art. 76.4(a)(ii):FOS+60 M	0.5	926
BO-242	-49.993098	15.773216	-49	59	35.15	15	46	23.58	Art. 76.4(a)(ii):FOS+60 M	0.5	926
BO-243	-49.985906	15.766711	-49	59	9.26	15	46	0.16	Art. 76.4(a)(ii):FOS+60 M	0.5	926
BO-244	-49.978749	15.760116	-49	58	43.50	15	45	36.42	Art. 76.4(a)(ii):FOS+60 M	0.5	926
BO-245	-49.971627	15.753431	-49	58	17.86	15	45	12.35	Art. 76.4(a)(ii):FOS+60 M	0.5	926
BO-246	-49.964541	15.746655	-49	57	52.35	15	44	47.96	Art. 76.4(a)(ii):FOS+60 M	0.5	926
BO-247	-49.957491	15.739791	-49	57	26.97	15	44	23.25	Art. 76.4(a)(ii):FOS+60 M	0.5	926
BO-248	-49.950478	15.732837	-49	57	1.72	15	43	58.21	Art. 76.4(a)(ii):FOS+60 M	0.5	926
BO-249	-49.943502	15.725795	-49	56	36.61	15	43	32.86	Art. 76.4(a)(ii):FOS+60 M	0.5	926

ECS	Latitude	Longitude		Latitud	le	L	_ongitu	de	Article 76 provision		ce from
Point	Degrees	Degrees	Deg.	Min.	Sec.	Deg.	Min.	Sec.	invoked	Naut. miles (M)	meters
BO-250	-49.936564	15.718666	-49	56	11.63	15	43	7.20	Art. 76.4(a)(ii):FOS+60 M	0.5	926
BO-251	-49.929664	15.711449	-49	55	46.79	15	42	41.22	Art. 76.4(a)(ii):FOS+60 M	0.5	926
BO-252	-49.922803	15.704146	-49	55	22.09	15	42	14.92	Art. 76.4(a)(ii):FOS+60 M	0.5	926
BO-253	-49.915980	15.696756	-49	54	57.53	15	41	48.32	Art. 76.4(a)(ii):FOS+60 M	0.5	926
BO-254	-49.909198	15.689280	-49	54	33.11	15	41	21.41	Art. 76.4(a)(ii):FOS+60 M	0.5	926
BO-255	-49.902455	15.681720	-49	54	8.84	15	40	54.19	Art. 76.4(a)(ii):FOS+60 M	0.5	926
BO-256	-49.895752	15.674075	-49	53	44.71	15	40	26.67	Art. 76.4(a)(ii):FOS+60 M	0.5	926
BO-257	-49.889091	15.666345	-49	53	20.73	15	39	58.84	Art. 76.4(a)(ii):FOS+60 M	0.5	926
BO-258	-49.882470	15.658532	-49	52	56.89	15	39	30.72	Art. 76.4(a)(ii):FOS+60 M	0.5	926
BO-259	-49.875892	15.650637	-49	52	33.21	15	39	2.29	Art. 76.4(a)(ii):FOS+60 M	0.5	926
BO-260	-49.869355	15.642659	-49	52	9.68	15	38	33.57	Art. 76.4(a)(ii):FOS+60 M	0.5	926
BO-261	-49.862861	15.634599	-49	51	46.30	15	38	4.55	Art. 76.4(a)(ii):FOS+60 M	0.5	926
BO-262	-49.856411	15.626457	-49	51	23.08	15	37	35.25	Art. 76.4(a)(ii):FOS+60 M	0.5	926
BO-263	-49.850003	15.618235	-49	51	0.01	15	37	5.65	Art. 76.4(a)(ii):FOS+60 M	0.5	926
BO-264	-49.843640	15.609933	-49	50	37.10	15	36	35.76	Art. 76.4(a)(ii):FOS+60 M	0.5	926
BO-265	-49.837321	15.601552	-49	50	14.36	15	36	5.59	Art. 76.4(a)(ii):FOS+60 M	0.5	926
BO-266	-49.831047	15.593091	-49	49	51.77	15	35	35.13	Art. 76.4(a)(ii):FOS+60 M	0.5	926
BO-267	-49.824818	15.584552	-49	49	29.34	15	35	4.39	Art. 76.4(a)(ii):FOS+60 M	0.5	926
BO-268	-49.818635	15.575936	-49	49	7.08	15	34	33.37	Art. 76.4(a)(ii):FOS+60 M	0.5	926
BO-269	-49.812497	15.567242	-49	48	44.99	15	34	2.07	Art. 76.4(a)(ii):FOS+60 M	0.5	926
BO-270	-49.806406	15.558472	-49	48	23.06	15	33	30.50	Art. 76.4(a)(ii):FOS+60 M	0.5	926
BO-271	-49.800362	15.549625	-49	48	1.30	15	32	58.65	Art. 76.4(a)(ii):FOS+60 M	0.5	926
BO-272	-49.794365	15.540704	-49	47	39.71	15	32	26.53	Art. 76.4(a)(ii):FOS+60 M	0.5	926
BO-273	-49.788416	15.531708	-49	47	18.30	15	31	54.15	Art. 76.4(a)(ii):FOS+60 M	0.5	926
BO-274	-49.782514	15.522637	-49	46	57.05	15	31	21.49	Art. 76.4(a)(ii):FOS+60 M	0.5	926
BO-275	-49.776662	15.513494	-49	46	35.98	15	30	48.58	Art. 76.4(a)(ii):FOS+60 M	0.5	926
BO-276	-49.770857	15.504277	-49	46	15.09	15	30	15.40	Art. 76.4(a)(ii):FOS+60 M	0.5	926
BO-277	-49.765103	15.494989	-49	45	54.37	15	29	41.96	Art. 76.4(a)(ii):FOS+60 M	0.5	926
BO-278	-49.759397	15.485629	-49	45	33.83	15	29	8.26	Art. 76.4(a)(ii):FOS+60 M	0.5	926
BO-279	-49.753742	15.476198	-49	45	13.47	15	28	34.31	Art. 76.4(a)(ii):FOS+60 M	0.5	926
BO-280	-49.748137	15.466696	-49	44	53.29	15	28	0.11	Art. 76.4(a)(ii):FOS+60 M	0.5	926
BO-281	-49.742582	15.457126	-49	44	33.30	15	27	25.65	Art. 76.4(a)(ii):FOS+60 M	0.5	926
BO-282	-49.737079	15.447486	-49	44	13.49	15	26	50.95	Art. 76.4(a)(ii):FOS+60 M	0.5	926
BO-283	-49.731627	15.437778	-49	43	53.86	15	26	16.00	Art. 76.4(a)(ii):FOS+60 M	0.5	926
BO-284	-49.726227	15.428002	-49	43	34.42	15	25	40.81	Art. 76.4(a)(ii):FOS+60 M	0.5	926

ECS	Latitude	Longitude		Latitud	le	ı	_ongitu	de	Article 76 provision		ce from us point
Point	Degrees	Degrees	Deg.	Min.	Sec.	Deg.	Min.	Sec.	invoked	Naut. miles (M)	meters
BO-285	-49.720879	15.418160	-49	43	15.17	15	25	5.38	Art. 76.4(a)(ii):FOS+60 M	0.5	926
BO-286	-49.715584	15.408251	-49	42	56.10	15	24	29.70	Art. 76.4(a)(ii):FOS+60 M	0.5	926
BO-287	-49.710341	15.398277	-49	42	37.23	15	23	53.80	Art. 76.4(a)(ii):FOS+60 M	0.5	926
BO-288	-49.705152	15.388238	-49	42	18.55	15	23	17.66	Art. 76.4(a)(ii):FOS+60 M	0.5	926
BO-289	-49.700016	15.378135	-49	42	0.06	15	22	41.28	Art. 76.4(a)(ii):FOS+60 M	0.5	926
BO-290	-49.694934	15.367968	-49	41	41.76	15	22	4.68	Art. 76.4(a)(ii):FOS+60 M	0.5	926
BO-291	-49.689907	15.357738	-49	41	23.66	15	21	27.86	Art. 76.4(a)(ii):FOS+60 M	0.5	926
BO-292	-49.684933	15.347447	-49	41	5.76	15	20	50.81	Art. 76.4(a)(ii):FOS+60 M	0.5	926
BO-293	-49.680015	15.337093	-49	40	48.05	15	20	13.54	Art. 76.4(a)(ii):FOS+60 M	0.5	926
BO-294	-49.675152	15.326679	-49	40	30.55	15	19	36.05	Art. 76.4(a)(ii):FOS+60 M	0.5	926
BO-295	-49.670345	15.316206	-49	40	13.24	15	18	58.34	Art. 76.4(a)(ii):FOS+60 M	0.5	926
BO-296	-49.665593	15.305672	-49	39	56.13	15	18	20.42	Art. 76.4(a)(ii):FOS+60 M	0.5	926
BO-297	-49.660897	15.295081	-49	39	39.23	15	17	42.29	Art. 76.4(a)(ii):FOS+60 M	0.5	926
BO-298	-49.656258	15.284431	-49	39	22.53	15	17	3.95	Art. 76.4(a)(ii):FOS+60 M	0.5	926
BO-299	-49.651676	15.273724	-49	39	6.03	15	16	25.41	Art. 76.4(a)(ii):FOS+60 M	0.5	926
BO-300	-49.647151	15.262961	-49	38	49.74	15	15	46.66	Art. 76.4(a)(ii):FOS+60 M	0.5	926
BO-301	-49.642683	15.252142	-49	38	33.66	15	15	7.71	Art. 76.4(a)(ii):FOS+60 M	0.5	926
BO-302	-49.638273	15.241268	-49	38	17.78	15	14	28.56	Art. 76.4(a)(ii):FOS+60 M	0.5	926
BO-303	-49.633921	15.230340	-49	38	2.11	15	13	49.22	Art. 76.4(a)(ii):FOS+60 M	0.5	926
BO-304	-49.629627	15.219358	-49	37	46.66	15	13	9.69	Art. 76.4(a)(ii):FOS+60 M	0.5	926
BO-305	-49.625391	15.208323	-49	37	31.41	15	12	29.96	Art. 76.4(a)(ii):FOS+60 M	0.5	926
BO-306	-49.621215	15.197237	-49	37	16.37	15	11	50.05	Art. 76.4(a)(ii):FOS+60 M	0.5	926
BO-307	-49.617097	15.186099	-49	37	1.55	15	11	9.96	Art. 76.4(a)(ii):FOS+60 M	0.5	926
BO-308	-49.613039	15.174910	-49	36	46.94	15	10	29.68	Art. 76.4(a)(ii):FOS+60 M	0.5	926
BO-309	-49.609041	15.163672	-49	36	32.55	15	9	49.22	Art. 76.4(a)(ii):FOS+60 M	0.5	926
BO-310	-49.605102	15.152385	-49	36	18.37	15	9	8.59	Art. 76.4(a)(ii):FOS+60 M	0.5	926
BO-311	-49.601223	15.141049	-49	36	4.40	15	8	27.78	Art. 76.4(a)(ii):FOS+60 M	0.5	926
BO-312	-49.597405	15.129666	-49	35	50.66	15	7	46.80	Art. 76.4(a)(ii):FOS+60 M	0.5	926
BO-313	-49.371613	14.456598	-49	22	17.81	14	27	23.75	Art. 76.4(a)(ii):FOS+60 M	29.62	54856
BO-314	-49.367801	14.445263	-49	22	4.08	14	26	42.95	Art. 76.4(a)(ii):FOS+60 M	0.5	926
BO-315	-49.364049	14.433882	-49	21	50.58	14	26	1.98	Art. 76.4(a)(ii):FOS+60 M	0.5	926
BO-316	-49.360358	14.422455	-49	21	37.29	14	25	20.84	Art. 76.4(a)(ii):FOS+60 M	0.5	926
BO-317	-49.356729	14.410983	-49	21	24.22	14	24	39.54	Art. 76.4(a)(ii):FOS+60 M	0.5	926
BO-318	-49.353161	14.399467	-49	21	11.38	14	23	58.08	Art. 76.4(a)(ii):FOS+60 M	0.5	926
BO-319	-49.349654	14.387907	-49	20	58.76	14	23	16.47	Art. 76.4(a)(ii):FOS+60 M	0.5	926

ECS	Latitude	Longitude		Latitud	le	L	_ongitu	de	Article 76 provision		ce from
Point	Degrees	Degrees	Deg.	Min.	Sec.	Deg.	Min.	Sec.	invoked	Naut. miles (M)	meters
BO-320	-49.346210	14.376305	-49	20	46.35	14	22	34.70	Art. 76.4(a)(ii):FOS+60 M	0.5	926
BO-321	-49.342827	14.364661	-49	20	34.18	14	21	52.78	Art. 76.4(a)(ii):FOS+60 M	0.5	926
BO-322	-49.339507	14.352975	-49	20	22.23	14	21	10.71	Art. 76.4(a)(ii):FOS+60 M	0.5	926
BO-323	-49.336249	14.341249	-49	20	10.50	14	20	28.50	Art. 76.4(a)(ii):FOS+60 M	0.5	926
BO-324	-49.333054	14.329484	-49	19	59.00	14	19	46.14	Art. 76.4(a)(ii):FOS+60 M	0.5	926
BO-325	-49.329923	14.317680	-49	19	47.72	14	19	3.65	Art. 76.4(a)(ii):FOS+60 M	0.5	926
BO-326	-49.326854	14.305837	-49	19	36.67	14	18	21.01	Art. 76.4(a)(ii):FOS+60 M	0.5	926
BO-327	-49.323849	14.293958	-49	19	25.85	14	17	38.25	Art. 76.4(a)(ii):FOS+60 M	0.5	926
BO-328	-49.320907	14.282042	-49	19	15.26	14	16	55.35	Art. 76.4(a)(ii):FOS+60 M	0.5	926
BO-329	-49.318029	14.270090	-49	19	4.90	14	16	12.32	Art. 76.4(a)(ii):FOS+60 M	0.5	926
BO-330	-49.315215	14.258103	-49	18	54.77	14	15	29.17	Art. 76.4(a)(ii):FOS+60 M	0.5	926
BO-331	-49.312465	14.246083	-49	18	44.87	14	14	45.90	Art. 76.4(a)(ii):FOS+60 M	0.5	926
BO-332	-49.309779	14.234029	-49	18	35.21	14	14	2.50	Art. 76.4(a)(ii):FOS+60 M	0.5	926
BO-333	-49.307158	14.221942	-49	18	25.77	14	13	18.99	Art. 76.4(a)(ii):FOS+60 M	0.5	926
BO-334	-49.304602	14.209824	-49	18	16.57	14	12	35.37	Art. 76.4(a)(ii):FOS+60 M	0.5	926
BO-335	-49.302110	14.197675	-49	18	7.60	14	11	51.63	Art. 76.4(a)(ii):FOS+60 M	0.5	926
BO-336	-49.299684	14.185495	-49	17	58.86	14	11	7.78	Art. 76.4(a)(ii):FOS+60 M	0.5	926
BO-337	-49.297322	14.173287	-49	17	50.36	14	10	23.83	Art. 76.4(a)(ii):FOS+60 M	0.5	926
BO-338	-49.295026	14.161049	-49	17	42.09	14	9	39.78	Art. 76.4(a)(ii):FOS+60 M	0.5	926
BO-339	-49.292796	14.148785	-49	17	34.06	14	8	55.62	Art. 76.4(a)(ii):FOS+60 M	0.5	926
BO-340	-49.290631	14.136493	-49	17	26.27	14	8	11.37	Art. 76.4(a)(ii):FOS+60 M	0.5	926
BO-341	-49.288531	14.124175	-49	17	18.71	14	7	27.03	Art. 76.4(a)(ii):FOS+60 M	0.5	926
BO-342	-49.286498	14.111832	-49	17	11.39	14	6	42.59	Art. 76.4(a)(ii):FOS+60 M	0.5	926
BO-343	-49.284531	14.099464	-49	17	4.31	14	5	58.07	Art. 76.4(a)(ii):FOS+60 M	0.5	926
BO-344	-49.282629	14.087073	-49	16	57.47	14	5	13.46	Art. 76.4(a)(ii):FOS+60 M	0.5	926
BO-345	-49.280795	14.074659	-49	16	50.86	14	4	28.77	Art. 76.4(a)(ii):FOS+60 M	0.5	926
BO-346	-49.279026	14.062222	-49	16	44.49	14	3	44.00	Art. 76.4(a)(ii):FOS+60 M	0.5	926
BO-347	-49.277324	14.049765	-49	16	38.37	14	2	59.15	Art. 76.4(a)(ii):FOS+60 M	0.5	926
BO-348	-49.275689	14.037287	-49	16	32.48	14	2	14.23	Art. 76.4(a)(ii):FOS+60 M	0.5	926
BO-349	-49.274120	14.024790	-49	16	26.83	14	1	29.24	Art. 76.4(a)(ii):FOS+60 M	0.5	926
BO-350	-49.272618	14.012273	-49	16	21.43	14	0	44.18	Art. 76.4(a)(ii):FOS+60 M	0.5	926
BO-351	-49.271183	13.999739	-49	16	16.26	13	59	59.06	Art. 76.4(a)(ii):FOS+60 M	0.5	926
BO-352	-49.269815	13.987188	-49	16	11.34	13	59	13.88	Art. 76.4(a)(ii):FOS+60 M	0.5	926
BO-353	-49.268515	13.974620	-49	16	6.65	13	58	28.63	Art. 76.4(a)(ii):FOS+60 M	0.5	926
BO-354	-49.267281	13.962037	-49	16	2.21	13	57	43.33	Art. 76.4(a)(ii):FOS+60 M	0.5	926

ECS	Latitude	Longitude		Latitud	le	L	_ongitu	de	Article 76 provision		ce from
Point	Degrees	Degrees	Deg.	Min.	Sec.	Deg.	Min.	Sec.	invoked	Naut. miles (M)	meters
BO-355	-49.266115	13.949439	-49	15	58.01	13	56	57.98	Art. 76.4(a)(ii):FOS+60 M	0.5	926
BO-356	-49.265016	13.936828	-49	15	54.06	13	56	12.58	Art. 76.4(a)(ii):FOS+60 M	0.5	926
BO-357	-49.263985	13.924203	-49	15	50.34	13	55	27.13	Art. 76.4(a)(ii):FOS+60 M	0.5	926
BO-358	-49.263021	13.911566	-49	15	46.87	13	54	41.64	Art. 76.4(a)(ii):FOS+60 M	0.5	926
BO-359	-49.262124	13.898918	-49	15	43.65	13	53	56.10	Art. 76.4(a)(ii):FOS+60 M	0.5	926
BO-360	-49.261295	13.886259	-49	15	40.66	13	53	10.53	Art. 76.4(a)(ii):FOS+60 M	0.5	926
BO-361	-49.260534	13.873591	-49	15	37.92	13	52	24.93	Art. 76.4(a)(ii):FOS+60 M	0.5	926
BO-362	-49.259841	13.860913	-49	15	35.43	13	51	39.29	Art. 76.4(a)(ii):FOS+60 M	0.5	926
BO-363	-49.259215	13.848228	-49	15	33.18	13	50	53.62	Art. 76.4(a)(ii):FOS+60 M	0.5	926
BO-364	-49.258658	13.835535	-49	15	31.17	13	50	7.93	Art. 76.4(a)(ii):FOS+60 M	0.5	926
BO-365	-49.258168	13.822836	-49	15	29.40	13	49	22.21	Art. 76.4(a)(ii):FOS+60 M	0.5	926
BO-366	-49.257746	13.810132	-49	15	27.88	13	48	36.47	Art. 76.4(a)(ii):FOS+60 M	0.5	926
BO-367	-49.257391	13.797422	-49	15	26.61	13	47	50.72	Art. 76.4(a)(ii):FOS+60 M	0.5	926
BO-368	-49.257105	13.784709	-49	15	25.58	13	47	4.95	Art. 76.4(a)(ii):FOS+60 M	0.5	926
BO-369	-49.256887	13.771993	-49	15	24.79	13	46	19.17	Art. 76.4(a)(ii):FOS+60 M	0.5	926
BO-370	-49.256736	13.759274	-49	15	24.25	13	45	33.39	Art. 76.4(a)(ii):FOS+60 M	0.5	926
BO-371	-49.256654	13.746554	-49	15	23.95	13	44	47.59	Art. 76.4(a)(ii):FOS+60 M	0.5	926
BO-372	-49.256640	13.733833	-49	15	23.90	13	44	1.80	Art. 76.4(a)(ii):FOS+60 M	0.5	926
BO-373	-49.256693	13.721113	-49	15	24.10	13	43	16.01	Art. 76.4(a)(ii):FOS+60 M	0.5	926
BO-374	-49.256815	13.708394	-49	15	24.53	13	42	30.22	Art. 76.4(a)(ii):FOS+60 M	0.5	926
BO-375	-49.257004	13.695676	-49	15	25.22	13	41	44.43	Art. 76.4(a)(ii):FOS+60 M	0.5	926
BO-376	-49.257262	13.682962	-49	15	26.14	13	40	58.66	Art. 76.4(a)(ii):FOS+60 M	0.5	926
BO-377	-49.257587	13.670251	-49	15	27.31	13	40	12.90	Art. 76.4(a)(ii):FOS+60 M	0.5	926
BO-378	-49.257981	13.657544	-49	15	28.73	13	39	27.16	Art. 76.4(a)(ii):FOS+60 M	0.5	926
BO-379	-49.258442	13.644842	-49	15	30.39	13	38	41.43	Art. 76.4(a)(ii):FOS+60 M	0.5	926
BO-380	-49.258971	13.632147	-49	15	32.29	13	37	55.73	Art. 76.4(a)(ii):FOS+60 M	0.5	926
BO-381	-49.259568	13.619458	-49	15	34.44	13	37	10.05	Art. 76.4(a)(ii):FOS+60 M	0.5	926
BO-382	-49.260232	13.606777	-49	15	36.84	13	36	24.40	Art. 76.4(a)(ii):FOS+60 M	0.5	926
BO-383	-49.260965	13.594105	-49	15	39.47	13	35	38.78	Art. 76.4(a)(ii):FOS+60 M	0.5	926
BO-384	-49.261765	13.581442	-49	15	42.35	13	34	53.19	Art. 76.4(a)(ii):FOS+60 M	0.5	926
BO-385	-49.262633	13.568789	-49	15	45.48	13	34	7.64	Art. 76.4(a)(ii):FOS+60 M	0.5	926
BO-386	-49.263568	13.556148	-49	15	48.85	13	33	22.13	Art. 76.4(a)(ii):FOS+60 M	0.5	926
BO-387	-49.264571	13.543518	-49	15	52.46	13	32	36.66	Art. 76.4(a)(ii):FOS+60 M	0.5	926
BO-388	-49.265641	13.530900	-49	15	56.31	13	31	51.24	Art. 76.4(a)(ii):FOS+60 M	0.5	926
BO-389	-49.266779	13.518297	-49	16	0.40	13	31	5.87	Art. 76.4(a)(ii):FOS+60 M	0.5	926

ECS	Latitude	Longitude		Latitud	le	L	_ongitu	de	Article 76 provision		ce from us point
Point	Degrees	Degrees	Deg.	Min.	Sec.	Deg.	Min.	Sec.	invoked	Naut. miles (M)	meters
BO-390	-49.267984	13.505707	-49	16	4.74	13	30	20.55	Art. 76.4(a)(ii):FOS+60 M	0.5	926
BO-391	-49.269256	13.493133	-49	16	9.32	13	29	35.28	Art. 76.4(a)(ii):FOS+60 M	0.5	926
BO-392	-49.270596	13.480575	-49	16	14.14	13	28	50.07	Art. 76.4(a)(ii):FOS+60 M	0.5	926
BO-393	-49.272002	13.468033	-49	16	19.21	13	28	4.92	Art. 76.4(a)(ii):FOS+60 M	0.5	926
BO-394	-49.273476	13.455509	-49	16	24.51	13	27	19.83	Art. 76.4(a)(ii):FOS+60 M	0.5	926
BO-395	-49.275016	13.443004	-49	16	30.06	13	26	34.81	Art. 76.4(a)(ii):FOS+60 M	0.5	926
BO-396	-49.276623	13.430517	-49	16	35.84	13	25	49.86	Art. 76.4(a)(ii):FOS+60 M	0.5	926
BO-397	-49.278297	13.418051	-49	16	41.87	13	25	4.98	Art. 76.4(a)(ii):FOS+60 M	0.5	926
BO-398	-49.280037	13.405606	-49	16	48.13	13	24	20.18	Art. 76.4(a)(ii):FOS+60 M	0.5	926
BO-399	-49.281844	13.393182	-49	16	54.64	13	23	35.46	Art. 76.4(a)(ii):FOS+60 M	0.5	926
BO-400	-49.283717	13.380781	-49	17	1.38	13	22	50.81	Art. 76.4(a)(ii):FOS+60 M	0.5	926
BO-401	-49.285657	13.368403	-49	17	8.36	13	22	6.25	Art. 76.4(a)(ii):FOS+60 M	0.5	926
BO-402	-49.287662	13.356050	-49	17	15.58	13	21	21.78	Art. 76.4(a)(ii):FOS+60 M	0.5	926
BO-403	-49.289733	13.343721	-49	17	23.04	13	20	37.40	Art. 76.4(a)(ii):FOS+60 M	0.5	926
BO-404	-49.291871	13.331418	-49	17	30.73	13	19	53.10	Art. 76.4(a)(ii):FOS+60 M	0.5	926
BO-405	-49.294073	13.319142	-49	17	38.66	13	19	8.91	Art. 76.4(a)(ii):FOS+60 M	0.5	926
BO-406	-49.296342	13.306893	-49	17	46.83	13	18	24.81	Art. 76.4(a)(ii):FOS+60 M	0.5	926
BO-407	-49.298676	13.294672	-49	17	55.23	13	17	40.82	Art. 76.4(a)(ii):FOS+60 M	0.5	926
BO-408	-49.301075	13.282480	-49	18	3.87	13	16	56.93	Art. 76.4(a)(ii):FOS+60 M	0.5	926
BO-409	-49.303539	13.270318	-49	18	12.74	13	16	13.14	Art. 76.4(a)(ii):FOS+60 M	0.5	926
BO-410	-49.306068	13.258186	-49	18	21.84	13	15	29.47	Art. 76.4(a)(ii):FOS+60 M	0.5	926
BO-411	-49.308661	13.246086	-49	18	31.18	13	14	45.91	Art. 76.4(a)(ii):FOS+60 M	0.5	926
BO-412	-49.311319	13.234018	-49	18	40.75	13	14	2.47	Art. 76.4(a)(ii):FOS+60 M	0.5	926
BO-413	-49.314042	13.221984	-49	18	50.55	13	13	19.14	Art. 76.4(a)(ii):FOS+60 M	0.5	926
BO-414	-49.316829	13.209982	-49	19	0.58	13	12	35.94	Art. 76.4(a)(ii):FOS+60 M	0.5	926
BO-415	-49.319680	13.198016	-49	19	10.85	13	11	52.86	Art. 76.4(a)(ii):FOS+60 M	0.5	926
BO-416	-49.322595	13.186085	-49	19	21.34	13	11	9.90	Art. 76.4(a)(ii):FOS+60 M	0.5	926
BO-417	-49.325573	13.174189	-49	19	32.06	13	10	27.08	Art. 76.4(a)(ii):FOS+60 M	0.5	926
BO-418	-49.328615	13.162331	-49	19	43.01	13	9	44.39	Art. 76.4(a)(ii):FOS+60 M	0.5	926
BO-419	-49.331720	13.150511	-49	19	54.19	13	9	1.84	Art. 76.4(a)(ii):FOS+60 M	0.5	926
BO-420	-49.334888	13.138729	-49	20	5.60	13	8	19.42	Art. 76.4(a)(ii):FOS+60 M	0.5	926
BO-421	-49.338120	13.126986	-49	20	17.23	13	7	37.15	Art. 76.4(a)(ii):FOS+60 M	0.5	926
BO-422	-49.341413	13.115283	-49	20	29.09	13	6	55.02	Art. 76.4(a)(ii):FOS+60 M	0.5	926
BO-423	-49.344769	13.103622	-49	20	41.17	13	6	13.04	Art. 76.4(a)(ii):FOS+60 M	0.5	926
BO-424	-49.348188	13.092001	-49	20	53.48	13	5	31.20	Art. 76.4(a)(ii):FOS+60 M	0.5	926

ECS	Latitude	Longitude		Latitud	le	ı	_ongitu	de	Article 76 provision	Distance from previous point		
Point	Degrees	Degrees	Deg.	Min.	Sec.	Deg.	Min.	Sec.	invoked	Naut. miles (M)	meters	
BO-425	-49.351668	13.080423	-49	21	6.00	13	4	49.52	Art. 76.4(a)(ii):FOS+60 M	0.5	926	
BO-426	-49.355210	13.068889	-49	21	18.76	13	4	8.00	Art. 76.4(a)(ii):FOS+60 M	0.5	926	
BO-427	-49.358814	13.057398	-49	21	31.73	13	3	26.63	Art. 76.4(a)(ii):FOS+60 M	0.5	926	
BO-428	-49.362478	13.045952	-49	21	44.92	13	2	45.43	Art. 76.4(a)(ii):FOS+60 M	0.5	926	
BO-429	-49.366204	13.034551	-49	21	58.34	13	2	4.38	Art. 76.4(a)(ii):FOS+60 M	0.5	926	
BO-430	-49.369991	13.023197	-49	22	11.97	13	1	23.51	Art. 76.4(a)(ii):FOS+60 M	0.5	926	
BO-431	-49.373838	13.011889	-49	22	25.82	13	0	42.80	Art. 76.4(a)(ii):FOS+60 M	0.5	926	
BO-432	-49.377746	13.000629	-49	22	39.88	13	0	2.27	Art. 76.4(a)(ii):FOS+60 M	0.5	926	
BO-433	-49.381713	12.989418	-49	22	54.17	12	59	21.90	Art. 76.4(a)(ii):FOS+60 M	0.5	926	
BO-434	-49.385741	12.978256	-49	23	8.67	12	58	41.72	Art. 76.4(a)(ii):FOS+60 M	0.5	926	
BO-435	-49.389828	12.967143	-49	23	23.38	12	58	1.72	Art. 76.4(a)(ii):FOS+60 M	0.5	926	
BO-436	-49.393974	12.956082	-49	23	38.30	12	57	21.89	Art. 76.4(a)(ii):FOS+60 M	0.5	926	
BO-437	-49.398179	12.945072	-49	23	53.44	12	56	42.26	Art. 76.4(a)(ii):FOS+60 M	0.5	926	
BO-438	-49.402442	12.934114	-49	24	8.79	12	56	2.81	Art. 76.4(a)(ii):FOS+60 M	0.5	926	
BO-439	-49.406764	12.923209	-49	24	24.35	12	55	23.55	Art. 76.4(a)(ii):FOS+60 M	0.5	926	
BO-440	-49.411145	12.912357	-49	24	40.12	12	54	44.49	Art. 76.4(a)(ii):FOS+60 M	0.5	926	
BO-441	-49.415583	12.901560	-49	24	56.10	12	54	5.62	Art. 76.4(a)(ii):FOS+60 M	0.5	926	
BO-442	-49.420078	12.890818	-49	25	12.28	12	53	26.95	Art. 76.4(a)(ii):FOS+60 M	0.5	926	
BO-443	-49.424631	12.880132	-49	25	28.67	12	52	48.48	Art. 76.4(a)(ii):FOS+60 M	0.5	926	
BO-444	-49.429241	12.869503	-49	25	45.27	12	52	10.21	Art. 76.4(a)(ii):FOS+60 M	0.5	926	
BO-445	-49.433908	12.858930	-49	26	2.07	12	51	32.15	Art. 76.4(a)(ii):FOS+60 M	0.5	926	
BO-446	-49.438630	12.848416	-49	26	19.07	12	50	54.30	Art. 76.4(a)(ii):FOS+60 M	0.5	926	
BO-447	-49.443409	12.837960	-49	26	36.27	12	50	16.66	Art. 76.4(a)(ii):FOS+60 M	0.5	926	
BO-448	-49.448244	12.827564	-49	26	53.68	12	49	39.23	Art. 76.4(a)(ii):FOS+60 M	0.5	926	
BO-449	-49.453134	12.817228	-49	27	11.28	12	49	2.02	Art. 76.4(a)(ii):FOS+60 M	0.5	926	
BO-450	-49.458078	12.806952	-49	27	29.08	12	48	25.03	Art. 76.4(a)(ii):FOS+60 M	0.5	926	
BO-451	-49.463078	12.796738	-49	27	47.08	12	47	48.26	Art. 76.4(a)(ii):FOS+60 M	0.5	926	
BO-452	-49.468132	12.786587	-49	28	5.28	12	47	11.71	Art. 76.4(a)(ii):FOS+60 M	0.5	926	
BO-453	-49.473240	12.776498	-49	28	23.67	12	46	35.39	Art. 76.4(a)(ii):FOS+60 M	0.5	926	
BO-454	-49.478402	12.766472	-49	28	42.25	12	45	59.30	Art. 76.4(a)(ii):FOS+60 M	0.5	926	
BO-455	-49.483618	12.756511	-49	29	1.02	12	45	23.44	Art. 76.4(a)(ii):FOS+60 M	0.5	926	
BO-456	-49.488886	12.746615	-49	29	19.99	12	44	47.81	Art. 76.4(a)(ii):FOS+60 M	0.5	926	
BO-457	-49.494207	12.736784	-49	29	39.14	12	44	12.42	Art. 76.4(a)(ii):FOS+60 M	0.5	926	
BO-458	-49.499580	12.727020	-49	29	58.49	12	43	37.27	Art. 76.4(a)(ii):FOS+60 M	0.5	926	
BO-459	-49.505006	12.717323	-49	30	18.02	12	43	2.36	Art. 76.4(a)(ii):FOS+60 M	0.5	926	

ECS	Latitude	Longitude		Latitud	le	L	_ongitu	de	Article 76 provision		ce from us point
Point	Degrees	Degrees	Deg.	Min.	Sec.	Deg.	Min.	Sec.	invoked	Naut. miles (M)	meters
BO-460	-49.510483	12.707693	-49	30	37.74	12	42	27.70	Art. 76.4(a)(ii):FOS+60 M	0.5	926
BO-461	-49.516011	12.698132	-49	30	57.64	12	41	53.27	Art. 76.4(a)(ii):FOS+60 M	0.5	926
BO-462	-49.521590	12.688639	-49	31	17.72	12	41	19.10	Art. 76.4(a)(ii):FOS+60 M	0.5	926
BO-463	-49.527220	12.679216	-49	31	37.99	12	40	45.18	Art. 76.4(a)(ii):FOS+60 M	0.5	926
BO-464	-49.532899	12.669863	-49	31	58.44	12	40	11.51	Art. 76.4(a)(ii):FOS+60 M	0.5	926
BO-465	-49.538629	12.660581	-49	32	19.06	12	39	38.09	Art. 76.4(a)(ii):FOS+60 M	0.5	926
BO-466	-49.544408	12.651371	-49	32	39.87	12	39	4.94	Art. 76.4(a)(ii):FOS+60 M	0.5	926
BO-467	-49.550236	12.642233	-49	33	0.85	12	38	32.04	Art. 76.4(a)(ii):FOS+60 M	0.5	926
BO-468	-49.556112	12.633167	-49	33	22.00	12	37	59.40	Art. 76.4(a)(ii):FOS+60 M	0.5	926
BO-469	-49.562037	12.624175	-49	33	43.33	12	37	27.03	Art. 76.4(a)(ii):FOS+60 M	0.5	926
BO-470	-49.568010	12.615257	-49	34	4.84	12	36	54.93	Art. 76.4(a)(ii):FOS+60 M	0.5	926
BO-471	-49.574030	12.606414	-49	34	26.51	12	36	23.09	Art. 76.4(a)(ii):FOS+60 M	0.5	926
BO-472	-49.580097	12.597645	-49	34	48.35	12	35	51.52	Art. 76.4(a)(ii):FOS+60 M	0.5	926
BO-473	-49.586211	12.588953	-49	35	10.36	12	35	20.23	Art. 76.4(a)(ii):FOS+60 M	0.5	926
BO-474	-49.592371	12.580337	-49	35	32.54	12	34	49.21	Art. 76.4(a)(ii):FOS+60 M	0.5	926
BO-475	-49.598577	12.571799	-49	35	54.88	12	34	18.48	Art. 76.4(a)(ii):FOS+60 M	0.5	926
BO-476	-49.604828	12.563338	-49	36	17.38	12	33	48.02	Art. 76.4(a)(ii):FOS+60 M	0.5	926
BO-477	-49.611124	12.554955	-49	36	40.05	12	33	17.84	Art. 76.4(a)(ii):FOS+60 M	0.5	926
BO-478	-49.617465	12.546651	-49	37	2.87	12	32	47.94	Art. 76.4(a)(ii):FOS+60 M	0.5	926
BO-479	-49.623850	12.538427	-49	37	25.86	12	32	18.34	Art. 76.4(a)(ii):FOS+60 M	0.5	926
BO-480	-49.630279	12.530282	-49	37	49.00	12	31	49.02	Art. 76.4(a)(ii):FOS+60 M	0.5	926
BO-481	-49.636751	12.522218	-49	38	12.30	12	31	19.99	Art. 76.4(a)(ii):FOS+60 M	0.5	926
BO-482	-49.643265	12.514236	-49	38	35.76	12	30	51.25	Art. 76.4(a)(ii):FOS+60 M	0.5	926
BO-483	-49.649823	12.506335	-49	38	59.36	12	30	22.81	Art. 76.4(a)(ii):FOS+60 M	0.5	926
BO-484	-49.656422	12.498516	-49	39	23.12	12	29	54.66	Art. 76.4(a)(ii):FOS+60 M	0.5	926
BO-485	-49.663063	12.490781	-49	39	47.03	12	29	26.81	Art. 76.4(a)(ii):FOS+60 M	0.5	926
BO-486	-49.669744	12.483128	-49	40	11.08	12	28	59.26	Art. 76.4(a)(ii):FOS+60 M	0.5	926
BO-487	-49.676467	12.475560	-49	40	35.28	12	28	32.02	Art. 76.4(a)(ii):FOS+60 M	0.5	926
BO-488	-49.683230	12.468076	-49	40	59.63	12	28	5.07	Art. 76.4(a)(ii):FOS+60 M	0.5	926
BO-489	-49.690032	12.460677	-49	41	24.12	12	27	38.44	Art. 76.4(a)(ii):FOS+60 M	0.5	926
BO-490	-49.696874	12.453364	-49	41	48.75	12	27	12.11	Art. 76.4(a)(ii):FOS+60 M	0.5	926
BO-491	-49.703754	12.446137	-49	42	13.52	12	26	46.09	Art. 76.4(a)(ii):FOS+60 M	0.5	926
BO-492	-49.710673	12.438996	-49	42	38.42	12	26	20.39	Art. 76.4(a)(ii):FOS+60 M	0.5	926
BO-493	-49.717630	12.431943	-49	43	3.47	12	25	54.99	Art. 76.4(a)(ii):FOS+60 M	0.5	926
BO-494	-49.724624	12.424977	-49	43	28.65	12	25	29.92	Art. 76.4(a)(ii):FOS+60 M	0.5	926

ECS	Latitude	Longitude		Latitud	le	L	_ongitu	de	Article 76 provision		ce from us point
Point	Degrees	Degrees	Deg.	Min.	Sec.	Deg.	Min.	Sec.	invoked	Naut. miles (M)	meters
BO-495	-49.731655	12.418099	-49	43	53.96	12	25	5.16	Art. 76.4(a)(ii):FOS+60 M	0.5	926
BO-496	-49.738723	12.411310	-49	44	19.40	12	24	40.72	Art. 76.4(a)(ii):FOS+60 M	0.5	926
BO-497	-49.745827	12.404611	-49	44	44.98	12	24	16.60	Art. 76.4(a)(ii):FOS+60 M	0.5	926
BO-498	-49.752966	12.398000	-49	45	10.68	12	23	52.80	Art. 76.4(a)(ii):FOS+60 M	0.5	926
BO-499	-49.760141	12.391480	-49	45	36.51	12	23	29.33	Art. 76.4(a)(ii):FOS+60 M	0.5	926
BO-500	-49.767350	12.385051	-49	46	2.46	12	23	6.18	Art. 76.4(a)(ii):FOS+60 M	0.5	926
BO-501	-50.495199	11.321267	-50	29	42.72	11	19	16.56	Art. 76.4(a)(ii):FOS+60 M	59.98	111083
BO-502	-50.988039	10.283077	-50	59	16.94	10	16	59.08	Art. 76.4(a)(ii):FOS+60 M	49.417	91520
BO-503	-51.334287	8.905876	-51	20	3.43	8	54	21.15	Art. 76.4(a)(ii):FOS+60 M	56.023	103755
BO-504	-51.374514	7.943798	-51	22	28.25	7	56	37.67	Art. 76.4(a)(ii):FOS+60 M	36.268	67168
BO-505	-51.396239	7.000581	-51	23	46.46	7	0	2.09	Art. 76.4(a)(ii):FOS+60 M	35.478	65705
BO-506	-51.396532	6.987284	-51	23	47.52	6	59	14.22	Art. 76.4(a)(ii):FOS+60 M	0.5	926
BO-507	-51.396894	6.973991	-51	23	48.82	6	58	26.37	Art. 76.4(a)(ii):FOS+60 M	0.5	926
BO-508	-51.397323	6.960704	-51	23	50.36	6	57	38.53	Art. 76.4(a)(ii):FOS+60 M	0.5	926
BO-509	-51.397820	6.947422	-51	23	52.15	6	56	50.72	Art. 76.4(a)(ii):FOS+60 M	0.5	926
BO-510	-51.398384	6.934147	-51	23	54.18	6	56	2.93	Art. 76.4(a)(ii):FOS+60 M	0.5	926
BO-511	-51.399016	6.920880	-51	23	56.46	6	55	15.17	Art. 76.4(a)(ii):FOS+60 M	0.5	926
BO-512	-51.399716	6.907621	-51	23	58.98	6	54	27.44	Art. 76.4(a)(ii):FOS+60 M	0.5	926
BO-513	-51.400484	6.894372	-51	24	1.74	6	53	39.74	Art. 76.4(a)(ii):FOS+60 M	0.5	926
BO-514	-51.401319	6.881133	-51	24	4.75	6	52	52.08	Art. 76.4(a)(ii):FOS+60 M	0.5	926
BO-515	-51.402221	6.867905	-51	24	8.00	6	52	4.46	Art. 76.4(a)(ii):FOS+60 M	0.5	926
BO-516	-51.403191	6.854688	-51	24	11.49	6	51	16.88	Art. 76.4(a)(ii):FOS+60 M	0.5	926
BO-517	-51.404228	6.841485	-51	24	15.22	6	50	29.35	Art. 76.4(a)(ii):FOS+60 M	0.5	926
BO-518	-51.405333	6.828295	-51	24	19.20	6	49	41.86	Art. 76.4(a)(ii):FOS+60 M	0.5	926
BO-519	-51.406505	6.815120	-51	24	23.42	6	48	54.43	Art. 76.4(a)(ii):FOS+60 M	0.5	926
BO-520	-51.407744	6.801960	-51	24	27.88	6	48	7.06	Art. 76.4(a)(ii):FOS+60 M	0.5	926
BO-521	-51.409050	6.788817	-51	24	32.58	6	47	19.74	Art. 76.4(a)(ii):FOS+60 M	0.5	926
BO-522	-51.410422	6.775690	-51	24	37.52	6	46	32.48	Art. 76.4(a)(ii):FOS+60 M	0.5	926
BO-523	-51.411862	6.762581	-51	24	42.70	6	45	45.29	Art. 76.4(a)(ii):FOS+60 M	0.5	926
BO-524	-51.413369	6.749492	-51	24	48.13	6	44	58.17	Art. 76.4(a)(ii):FOS+60 M	0.5	926
BO-525	-51.414942	6.736421	-51	24	53.79	6	44	11.12	Art. 76.4(a)(ii):FOS+60 M	0.5	926
BO-526	-51.416582	6.723372	-51	24	59.70	6	43	24.14	Art. 76.4(a)(ii):FOS+60 M	0.5	926
BO-527	-51.418289	6.710343	-51	25	5.84	6	42	37.24	Art. 76.4(a)(ii):FOS+60 M	0.5	926
BO-528	-51.420061	6.697337	-51	25	12.22	6	41	50.41	Art. 76.4(a)(ii):FOS+60 M	0.5	926
BO-529	-51.421900	6.684354	-51	25	18.84	6	41	3.67	Art. 76.4(a)(ii):FOS+60 M	0.5	926

ECS	Latitude		Latitud	le	Longitude			Article 76 provision	Distance from previous point		
Point	Degrees	Degrees	Deg.	Min.	Sec.	Deg.	Min.	Sec.	invoked	Naut. miles (M)	meters
BO-530	-51.423805	6.671395	-51	25	25.70	6	40	17.02	Art. 76.4(a)(ii):FOS+60 M	0.5	926
BO-531	-51.425777	6.658460	-51	25	32.80	6	39	30.46	Art. 76.4(a)(ii):FOS+60 M	0.5	926
BO-532	-51.427814	6.645551	-51	25	40.13	6	38	43.98	Art. 76.4(a)(ii):FOS+60 M	0.5	926
BO-533	-51.429917	6.632669	-51	25	47.70	6	37	57.61	Art. 76.4(a)(ii):FOS+60 M	0.5	926
BO-534	-51.432085	6.619814	-51	25	55.51	6	37	11.33	Art. 76.4(a)(ii):FOS+60 M	0.5	926
BO-535	-51.434319	6.606986	-51	26	3.55	6	36	25.15	Art. 76.4(a)(ii):FOS+60 M	0.5	926
BO-536	-51.436618	6.594188	-51	26	11.83	6	35	39.08	Art. 76.4(a)(ii):FOS+60 M	0.5	926
BO-537	-51.438983	6.581420	-51	26	20.34	6	34	53.11	Art. 76.4(a)(ii):FOS+60 M	0.5	926
BO-538	-51.441412	6.568682	-51	26	29.08	6	34	7.26	Art. 76.4(a)(ii):FOS+60 M	0.5	926
BO-539	-51.443906	6.555976	-51	26	38.06	6	33	21.51	Art. 76.4(a)(ii):FOS+60 M	0.5	926
BO-540	-51.446465	6.543302	-51	26	47.28	6	32	35.89	Art. 76.4(a)(ii):FOS+60 M	0.5	926
BO-541	-51.491318	6.106961	-51	29	28.75	6	6	25.06	Art. 76.4(a)(ii):FOS+60 M, 200 M	16.592	30728

Points 1 and 541 are located at the intersection of a line not greater than 60 M between point 2 and the 60 M arc subtended by FOS 1 and between point 540 and the 60 M arc subtended by FOS 12 respectively

ANNEX II: REFERENCES

- 1. Crosby, A.G, D. McKenzie, and J.G. Sclater (2006). The relationship between depths, age and gravity in the oceans. *Geophysical Journal International*, v. 166, p 553-573. (August 2006).
- 2. Dick, H.J.B., J. Lin, and H. Schouten (2002). An ultraslow-spreading class of Ocean Ridge. *Nature*, v. 426, p 405-412 (November 2003).
- 3. Georgen, J.E., J. Lin, and H.J.B. Dick (2001). Evidence from gravity anomalies for interactions of the Marion and Bouvet hotspots with the Southwest Indian Ridge: effects of transform offsets. *Earth and Planetary Sciences Letters*, v. 187, p 283-300 (May 2001).
- 4. Konig, M. and W. Jokat (2006). The Mesozoic break-up of the Weddell Sea. *Journal of Geophysical Research*, v. 111, issue B-12 (December 2006).
- 5. Ligi, M., E. Bonatti, G. Bortoluzzi, G. Carrara, P. Fabretti, D. Penitenti, D. Gilod, A.A. Peyve, S. Skolonev and N. Turko (1997). Death and Transfiguration of a Triple Junction in the South Atlantic. *Science*, v. 276, p 243-245 (11 April 1997).
- 6. Lin, J., H.J.B. Dick, H. Schouten and J. Georgen (2001). Evidence for Off-Axis Volcanic Relicts of the Bouvet Hotspot and its interaction with the Southwest Indian Ridge. *American Geophysical Union*, Fall Meeting 2001, Abstract # T31D-10.
- 7. Mark, K.M. and A.A. Tikku (2001). Cretaceous reconstructions of east Antarctica, Africa and Madagascar. *Earth and Planetary Science Letters*, v. 186, p 479-495 (April 2001).
- 8. O'Conor, J.M., W. Jokat, A.P. Le Roex, C. Class, J.R. Wijbrans, S. Kebling, K.F. Kuiper and O. Nebel (2012). Hot Spot trails in the South Atlantic controlled by Plume and Plate tectonic processes. *Nature geoscience*, v. 5, p 735-738 (October 2012).
- 9. Pearce, J.A., P.E. Baker, P.K. Harvey and I.W. Luff (1995). Geochemical Evidence for Subduction Fluxes, Mantle Melting and Fractional Crystallization Beneath the South Sandwich Island Arc. *Journal of Petrology*, v. 36, issue 4, p 1073-1109 (August 1995).
- Simonov, V.A., A.A. Peyve, V. Yu. Kolobov, A.A. Milosnov and S.V. Kovyazin (1996). Magmatic and hydrothermal processes in the Bouvet Triple Junction Region (South Atlantic). *Terra Nova*, v. 8, p 415-424 (September 1996).
- 11. Simonov, V.A., A.A. Peyve, V.Yu. Kolobov, and Yu. V. Tikunov (2000). Geochemistry and geodynamics of mafic rocks from the vicinity of the Bouvet Triple Junction, Southern Atlantic (in Russian). Petrologiya, v. 8, p 43 -58 (January 2000).
- 12. Wen, L (2006). A compositional anomaly at the Earth's core—mantle boundary as an anchor to the relatively slowly moving surface hotspots and as source to the DUPAL anomaly. *Earth and Planetary Science Letters*, v. 246, p 138–148 (2006).
- 13. Williams H.H. and R.T. Eubank (1995). Hydrocarbon habitat in the rift graben of the Central Sumatra Basin, Indonesia *in* Lambiase J.J. (ed) Hydrocarbon Habitat in rift basins, *Geological Society Special Publication* v. 80, p 331-371. (August 1995).